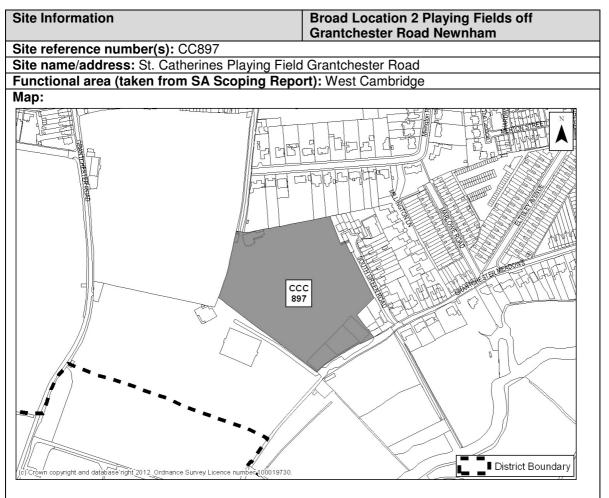
Site Assessments of Rejected Green Belt Sites for Broad Location 2

Cambridge City Council / South Cambridgeshire District Council

Green Belt Site and Sustainability Appraisal Assessment Proforma



Site description:

This is one of a number of college playing fields located to the south of Newnham off Granchester Road. The area is relatively level with views into open countryside to the south towards Grantchester and along the River Cam immediately east. The land is slightly elevated above the land to the east that forms part of the Cam river valley and Grantchester Meadows. The southern section of the Pembroke playing field to the south is located in South Cambridgeshire.

Current use(s): Sports Pavilion

Proposed use(s): Residential

Site size (ha): 2.71 South Cambridgeshire:0.00ha Cambridge: 2.71ha Assumed net developable area: 1.35-2.03 (assuming 50%net or 75% net) Assumed residential density: 45dph Potential residential capacity: 61-91

Site owner/promoter: Owner known

Landowner has agreed to promote site for development?: No

Site origin: Site submitted by member of the public

Relevant planning history: No relevant planning applications for residential use.		
Level 1 Part A: Strategic Considerations		
	il's Sustainable Development	t Strategy (SDS)
Criteria	Performance (fill with relevant colour R G B or RR R A G GG etc and retain only chosen score text)	Comments
Is the site within an area that has been identified as suitable for development in the SDS?	R = No G = Yes	
Flood Risk		-
Criteria	Performance	Comments
Is site within a flood zone?	G = Flood risk zone 1	Green: The location lies entirely within Flood Risk Zone 1 (the lowest level of river flood risk).
Is site at risk from surface water flooding?	G = Low risk	Green:No surface water issues.
Green Belt		
Criteria	Performance	Comments
What effect would the development of this site have on Green Belt purposes, and other matters important to the special character of Cambridge and setting?	See below	Site is immediately adjacent to a Defining Character Area and Green corridor (River Cam)
To preserve the unique character of Cambridge as a compact and dynamic City with a thriving historic core	Distance from edge of the defined City Centre in Kilometres to approximate centre of site is under 2.5Km RR = Very high and high impacts.	Green: The west edge of Cambridge is important because it demonstrates compactness. However development in this location would do little to increase distance from edge to centre.
To prevent communities in the environs of Cambridge from merging into one another and with the City.	A = Some impact, but capable of mitigation	Amber: Development would decrease distance between City and Grantchester but could be mitigated.
To maintain and enhance the quality of the setting of Cambridge	RR = Very high and high impacts	Red, red: The setting of the City and edge of Newnham/Grantchester Meadows would be significantly negatively affected by developing close to the River Cam corridor.
Key views of Cambridge / Important views	R = Significant negative impact from loss or	Red: Significant negative impact on views from

Soft green edge to the CityR = Existing high quality edge, significant negative impacts incapable of mitigation.Red: There would be significant negative impacts on the soft green edge. It would be unlikely that the boundary with Grantchester Meadows could be mitigated satisfactorily.Distinctive urban edgeR = Existing high quality edge, significant negative impacts incapable of mitigation.Red: Grantchester Meadows is a distinctive City edge with high historic, cultural and environmental value. Development would have a significant negative impact.Green corridors penetrating into the CityR = Significant negative impact from loss of land formitigationRed: Significant negative impact.The distribution, physical separation, setting, scale and character of Green BeltA = Negative impacts but capable of partial mitigationAmber: Any development would decrease the distance between the City and Grantchester but could be mitigated.Overall conclusion on Green BeltR = Significant negative impacts incapable of satisfactory mitigationRed: The strongly rural landscape would be negatively impactsOverall conclusion on Green BeltRR = Very high and high impactsRed, Red: Development would be highly damaging to the setting of the city and have a negative impact on the Green corridor, Defining Character Area and quality landscape of GrantchesterImpact on national Nature Conservation Designations CriteriaPerformance G = Site is not near to an SSI with no or negligible impactsWould allocation impact upon a Scheduled AncientSettis not no or adjacent to a SAMGreen: No <th></th> <th>degradation of views.</th> <th>Grantchester Meadows</th>		degradation of views.	Grantchester Meadows
edge, significant negative impacts incapable of mitigation. significant negative impact on the soft green edge. It would be unlikely that the boundary with Grantchester Meadows could be mitigated satisfactorily. Distinctive urban edge R = Existing high quality edge, significant negative impacts incapable of mitigation. Red: Grantchester Meadows could be mitigated satisfactorily. Distinctive urban edge R = Existing high quality edge, significant negative impacts incapable of mitigation. Red: Grantchester Meadows is a distinctive City edge with high historic, cultural and environmental value. Development would have a significant negative impact from loss of land forming part of a green corridor, incapable of mitigation Red: Significant negative impact on Green (river) Corridor. The distribution, physical separation, setting, scale and character of Green Belt villages (SCDC only) A = Negative impacts but capable of partial mitigation Amber: Any development would be mitigated. A landscape which has a strongly rural character R = Significant negative impacts out suisfactory mitigation Red: The strongly rural landscape would be mitigated. Overall conclusion on Green Belt RR = Very high and high impacts Red, Red: Development would be nightly damaging to the setting of the city and have a negative impact on the Green corridor, Defining Character Area and quality landscape of Grantchester Meadows. Impact on national Nature Conservation Designations Comments Green: No Criteria Performance Comments Green: No			footpath and Grantchester Road.
Impacts incapable of mitigation.on the soft green edge. It would be unlikely that the soundary with Grantchester 	Soft green edge to the City	R = Existing high quality	Red: There would be
mitigation. would be unikledy that the boundary with Granchester Meadows could be mitigated satisfactorily. Distinctive urban edge R = Existing high quality edge, significant negative impacts incepable of mitigation. Red: Granchester Distinctive urban edge R = Significant negative impacts incepable of mitigation. Red: Significant negative impact. Green corridors penetrating into the City R = Significant negative impact from loss of land forming part of a green corridor, incapable of mitigation Red: Significant negative impact on Green (river) The distribution, physical separation, setting, scale and character of Green Belt villages (SCDC only) A = Negative impacts but capable of partial mitigation Amber: Any development would be mitigated. A landscape which has a strongly rural character R = Significant negative impacts incapable of satisfactory mitigation Red: The strongly rural landscape would be negatively impacted. Overall conclusion on Green Belt R = Very high and high impacts Red, Red: Development would be highly damaging to the setting of the city and have a negative impact on the Green corridor, Defining Character Area and quality landscape of Grantchester Meadows. Impact on national Nature Conservation Designations Green: No Criteria Performance Comments Would allocation impact upon a Site of Special SSt with no or negligible Green: No Scheduled Ancient G = S			
Distinctive urban edge R = Existing high quality edge, significant negative impacts incapable of mitigation. Red: Grantchester Meadows is a distinctive (City edge with high historic, cultural and environmental value. Development would have a significant negative impact from loss of land forming part of a green corridor, incapable of mitigation Red: Significant negative impact. The distribution, physical separation, setting, scale and character of Green Belt villages (SCDC only) A = Negative impacts but capable of partial mitigation Amber: Any development would decrease the distance between the City and Grantchester but could be mitigated. Overall conclusion on Green Belt RR = Very high and high impacts Red: Red: Development would be highly damaging to the setting of the city and have a negative impacts. Overall conclusion on Green Belt RR = Very high and high impacts Red, Red: Development would be highly damaging to the setting of the city and have a negative impact on the setting of the city and have a negative impact on the setting of the city and have a negative impact on the setting of the city and have a negative impact on the Setter Area and quality landscape of Grantchester Meadows. Impact on national Nature Conservation Designations Scientific Interest (SSSI)? Performance Comments Green: No Multa llocation impact upon a Site of Special Scientific Interest (SSSI)? Performance Comments Green: No Mill allocation impact upon a Scheduled Ancient Monument (SAM)? Green to or or algacent to a SAM Green: No			
Meadows could be mitigated satisfactority.Distinctive urban edgeH = Existing high quality edge, significant negative impacts incapable of mitigation.Red: Grantchester Meadows is a distinctive City edge with high historic, cultural and environmental value. Development would have a significant negative impact from loss of land forming part of a green corridor, incapable of mitigationRed: Significant negative impact on Green (river)The distribution, physical separation, setting, scale and character of Green BeltA = Negative impacts but capable of partial mitigationAmber: Any development would decrease the distance between the City and Grantchester but could be mitigated.A landscape which has a strongly rural characterR = Significant negative impacts incapable of satisfactory mitigationRed: The strongly rural landscape would be negatively impacted.Overall conclusion on Green BeltRR = Very high and high impactsRed, Red: Development would accease of Grantchester would be corridor, perining to the setting of the city and have a negative impact on the Green corridor, Defining Character Area and quality landscape of Grantchester Meadows.Overall conclusion on Green BeltRR = Very high and high impactsRed, Red: Development would be highly damaging to the setting of the city and have a negative impact on the Green corridor, Defining Character Area and quality landscape of Grantchester Meadows.Impact on national Nature Conservation Designations Scientific Interest (SSSI)?PerformanceComments Green: NoMuil allocation impact upon a Site of Special Scientific Interest (SSSI)? <t< td=""><td></td><td>mitigation.</td><td>-</td></t<>		mitigation.	-
Distinctive urban edgeR = Existing high quality edge, significant negative impacts incapable of mitigation.Red: Grantchester Meadows is a distinctive City edge with high historic, cultural and environmental value. Development would have a significant negative impact.Green corridors penetrating into the CityR = Significant negative impact from loss of land forming part of a green corridor, incapable of mitigationRed: Significant negative impact.The distribution, physical separation, setting, scale and character of Green BeltA = Negative impacts but capable of partial mitigationAmber: Any development would decrease the distance between the City and Grantchester but could be mitigated.Qverall conclusion on Green BeltR = Significant negative impacts incapable of satisfactory mitigationRed: The strongly rural landscape would be negatively impacted.Overall conclusion on Green BeltRR = Very high and high impactsRed: Development would be highly damaging to the setting of the city and have a negative impact on the Green Corridor, Defining Character Area and quality landscape of Grantchester Meadows.Impact on national Nature Conservation Designations Scientific Interest (SSSI)?Site is not near to an SSI with no or negligible impactsImpact on National Heritage AssetsGreen: NoWill allocation impact Scientific Interest (SSSI)?Performance mactsConterin Monument (SAM)?Green to or or adjacent to a SAM			
Distinctive urban edge R = Existing high quality edge, significant negative impacts incapable of mitigation. Red: Grantchester Meadows is a distinctive City edge with high historic, cultural and environmental value. Development would have a significant negative impact from loss of land forming part of a green corridor, incapable of mitigation Red: Significant negative impact. The distribution, physical separation, setting, scale and character of Green Belt A = Negative impacts but capable of partial mitigation Amber: Any development would decrease the distance between the City and Grantchester but could be mitigated. A landscape which has a strongly rural character R = Significant negative impacts incapable of satisfactory mitigation Red: The strongly rural landscape would be negatively impacts Overall conclusion on Green Belt RR = Very high and high impacts Red: The strongly rural landscape would be negatively impact on the Green corridor, Defining Character Area and quality landscape of Grantchester Overall conclusion on Green Belt RR = Very high and high impacts Red: Development would be highly damaging to the setting of the city and have a negative impact on the Green corridor, Defining Character Area and quality landscape of Grantchester Meadows. Impact on national Nature Conservation Designations Green: No Would allocation impact upon a Site of Special Scientific Interest (SSSI)? Performance Comments			
impacts incapable of miligation.City edge with high historic, cultural and environmental value. Development would have a significant negative impact.Green corridors penetrating into the CityR = Significant negative impact from loss of land forming part of a green corridor, incapable of miligationRed: Significant negative impact on Green (river) Corridor.The distribution, physical separation, setting, scale and character of Green BeltA = Negative impacts but capable of partial mitigationAmber: Any development would decrease the distance between the City and Grantchester but could be mitigated.A landscape which has a strongly rural characterR = Significant negative impacts incapable of satisfactory mitigationRed: The strongly rural landscape would be negatively impacted.Overall conclusion on Green BeltRR = Very high and high impactsRed, Red: Development would be highly damaging to the setting of the city and have a negative impact on the Green corridor, Defining Character Area and quality landscape of Grantchester Meadows.Impact on national Nature Conservation Designations CriteriaPerformanceCommentsWould allocation impact upon a Site of Special Scientific Interest (SSS)?PerformanceCommentsOriteriaPerformanceCommentsOriteriaPerformanceCommentsOriteriaPerformanceCommentsOriteriaPerformanceCommentsOriteriaPerformanceCommentsOriteriaPerformanceCommentsOriteriaPerformanceComments <tr< td=""><td>Distinctive urban edge</td><td>R = Existing high quality</td><td></td></tr<>	Distinctive urban edge	R = Existing high quality	
mitigation.cultural and environmental value. Development would have a significant negative impact.Green corridors penetrating into the CityR = Significant negative impact from loss of land forming part of a green corridor, incapable of mitigationRed: Significant negative impact on Green (river) Corridor.The distribution, physical separation, setting, scale and character of Green BeltA = Negative impacts but capable of partial mitigationAmber: Any development would decrease the distance between the City and Grantchester but could be mitigated.A landscape which has a strongly rural characterR = Significant negative impacts incapable of satisfactory mitigationRed: The strongly rural landscape would be negatively impacted.Overall conclusion on Green BeltRH = Very high and high impactsRed: Development would be highly damaging to the setting of the city and have a negative impact on the Green corridor, Defining Character Area and quality landscape of Grantchester Meadows.Impact on national Nature Conservation Designations criteriaPerformanceCommentsMould allocation impact upon a Site of Special Scientific Interest (SSSI)?PerformanceCommentsOriteria upon a Site of Special Scientific Interest (SSSI)?PerformanceCommentsOriteria upon a Site of Special Scientific Interest (SSM)?PerformanceCommentsOriteria upon a Scheduled Ancient Monument (SAM)?PerformanceCommentsOriteria upon a Scheduled Ancient Monument (SAM)?PerformanceComments	-		
Green corridors penetrating into the CityR = Significant negative impact from loss of land forming part of a green corridor, incapable of mitigationRed: Significant negative impact on Green (river) Corridor.The distribution, physical separation, setting, scale and character of Green Belt villages (SCDC only)A = Negative impacts but capable of partial mitigationAmber: Any development would decrease the distance between the City and Grantchester but could be mitigated.A landscape which has a strongly rural characterR = Significant negative impacts incapable of satisfactory mitigationRed: The strongly rural landscape would be negatively impacted.Overall conclusion on Green BeltRR = Very high and high impactsRed, Red: Development would be highly damaging to the setting of the city and have a negative impact on the Green corridor, Defining Character Area and quality landscape of Grantchester Meadows.Impact on national Nature Conservation Designations Scientific Interest (SSSI)?PerformanceComments Green: NoWould allocation impact upon a Site of Special Scientific Interest (SSSI)?PerformanceComments Green: NoUpon a Site of Special Scientific Interest (SSM)?PerformanceCommentsUpon a Site of Special Scientific Interest (SSM)?Site is not on or adjacent to a SAMGreen: No			
Area and set of the cityR = Significant negative impact form loss of land forming part of a green corridor, incapable of mitigationRed: Significant negative impact on Green (river) Corridor.The distribution, physical separation, setting, scale and character of Green Belt villages (SCDC only)A = Negative impacts but capable of partial mitigationAmber: Any development would decrease the distance between the City and Grantchester but could be mitigated.A landscape which has a strongly rural characterR = Significant negative impacts incapable of satisfactory mitigationRed: The strongly rural landscape would be negatively impacted.Overall conclusion on Green BeltRR = Very high and high impactsRed, Red: Development would be highly damaging to the setting of the city and have a negative impact on the Green corridor, Defining Character Area and quality landscape of Grantchester Meadows.Impact on national Nature Conservation Designation scientific Interest (SSSI)?G = Site is not near to an SSI with no or negligible impactsWould allocation impact upon a Site of Special Scientific Interest (SSM)?G = Site is not on or adjacent to a SAMGreen: No		mitigation.	
Green corridors penetrating into the CityR = Significant negative impact from loss of land forming part of a green corridor, incapable of mitigationRed: Significant negative impact on Green (river) Corridor.The distribution, physical separation, setting, scale and character of Green Belt villages (SCDC only)A = Negative impacts but capable of partial mitigationAmber: Any development would decrease the distance between the City and Grantchester but could be mitigated.A landscape which has a strongly rural characterR = Significant negative impacts incapable of satisfactory mitigationRed: The strongly rural landscape would be negatively impacted.Overall conclusion on Green BeltRR = Very high and high impactsRed, Red: Development would be highly damaging to the setting of the city and have a negative impact on the Green corridor, Defining Character Area and quality landscape of Grantchester Meadows.Impact on national Nature Conservation Designations CriteriaG = Site is not near to an SSSI with no or negligible impactsWould allocation impact Scientific Interest (SSSI)?G = Site is not on or adjacent to a SAMGreen: No			
into the CityImpact from loss of land forming part of a green corridor, incapable of miligationimpact on Green (river) Corridor.The distribution, physical separation, setting, scale and character of Green Belt villages (SCDC only)A = Negative impacts but capable of partial mitigationAmber: Any development would decrease the distance between the City and Grantchester but could be mitigated.A landscape which has a strongly rural characterR = Significant negative impacts incapable of satisfactory mitigationRed: The strongly rural landscape would be negatively impacted.Overall conclusion on Green BeltRR = Very high and high impactsRed, Red: Development would be highly damaging to the setting of the city and have a negative impact on the Green corridor, Defining Character Area and quality landscape of Grantchester Meadows.Impact on national Nature Conservation Designations upon a Site of Special scientific Interest (SSSI)?Red SestsCriteriaPerformanceComments Green: NoWuld allocation impact upon a Site of Special a Scheduled Ancient Monument (SAM)?Set is not on or adjacent to a SAM			3
Image: Intervention of the control of a green corridor, incapable of mitigationCorridor.The distribution, physical separation, setting, scale and character of Green Belt villages (SCDC only)A = Negative impacts but capable of partial mitigationAmber: Any development would decrease the distance between the City and Grantchester but could be mitigated.A landscape which has a strongly rural characterR = Significant negative impacts incapable of satisfactory mitigationRed: The strongly rural landscape would be negatively impacted.Overall conclusion on Green BeltRR = Very high and high impactsRed, Red: Development would be highly damaging to the setting of the city and have a negative impact on the Green corridor, Defining Character Area and quality landscape of Grantchester Meadows.Impact on national Nature Conservation DesignationsGreen: NoCriteriaPerformanceCommentsWould allocation impact upon a Site of Special scientific Interest (SSSI)?Site is not near to an SSI with no or negligible impactsImpact on National Heritage AssetsCriteriaPerformanceCriteriaPerformanceCommentsMuld allocation impact upon a Scheduled AncientG = Site is not nor a dijacent to a SAM			Red: Significant negative
corridor, incapable of mitigationA = Negative impacts but capable of partial mitigationAmber: Any development would decrease the distance between the City and Grantchester but could be mitigated.A landscape which has a strongly rural characterR = Significant negative impacts incapable of satisfactory mitigationAmber: Any development would decrease the distance between the City and Grantchester but could be mitigated.Overall conclusion on Green BeltRR = Very high and high impactsRed: Development would be highly damaging to the setting of the city and have a negative impact on the Green corridor, Defining Character Area and quality landscape of GrantchesterImpact on national Nature Conservation DesignationsGreen: NoCriteriaPerformanceCommentsWould allocation impact upon a Site of Special Scientific Interest (SSSI)?PerformanceCommentsImpact on National Heritage AssetsCommentsGreen: NoWill allocation impact upon a Scheduled Ancient Monument (SAM)?PerformanceCommentsWill allocation impact upon a Scheduled Ancient Monument (SAM)?PerformanceCommentsComments Monument (SAM)?PerformanceCommentsComment SAMPerformanceCommentsComment SAMPerformanceCommentsComment SAMPerformanceComments	into the City		
mitigationThe distribution, physical separation, setting, scale and character of Green BeltA = Negative impacts but capable of partial mitigationAmber: Any development would decrease the distance between the City and Grantchester but could be mitigated.A landscape which has a strongly rural characterR = Significant negative impacts incapable of satisfactory mitigationRed: The strongly rural landscape would be negatively impacted.Overall conclusion on Green BeltRR = Very high and high impactsRed: Development would be highly damaging to the setting of the city and have a negative impact on the Green corridor, Defining Character Area and quality landscape of Grantchester Meadows.Impact on national Nature Conservation Designations Would allocation impact upon a Site of Special Scientific Interest (SSSI)?PerformanceComments Green: NoImpact on National Heritage Will allocation impact upon a Scheduled Ancient Monument (SAM)?PerformanceComments Green: No			Corridor.
The distribution, physical separation, setting, scale and character of Green BeltA = Negative impacts but capable of partial mitigation and character of Green BeltAmber: Any development would decrease the distance between the City and Grantchester but could be mitigated.A landscape which has a strongly rural characterH = Significant negative impacts incapable of satisfactory mitigationRed: The strongly rural landscape would be negatively impacted.Overall conclusion on Green BeltRR = Very high and high impactsRed, Red: Development would be highly damaging to the setting of the city and have a negative impact on the Green corridor, Defining Character Area and quality landscape of Grantchester Meadows.Impact on national Nature Conservation DesignationsG = Site is not near to an SSI with no or negligible impactsWould allocation impact upon a Site of Special Scientific Interest (SSSI)?PerformanceCommentsImpact on National Heritage AssetsCommentsGreen: NoWill allocation impact will allocation impact upon a Scheduled Ancient Monument (SAM)?PerformanceCommentsWill allocation impact to a SAMG = Site is not on or adjacent to a SAMGreen: No			
separation, setting, scale and character of Green Belt villages (SCDC only)capable of partial mitigation and Grantchester but could be mitigated.A landscape which has a strongly rural characterR = Significant negative impacts incapable of satisfactory mitigationRed: The strongly rural landscape would be negatively impacted.Overall conclusion on Green BeltRR = Very high and high impactsRed: Development would be highly damaging to the setting of the city and have a negative impact on the Green corridor, Defining Character Area and quality landscape of Grantchester Meadows.Impact on national NaturePerformanceComments G = Site is not near to an SSI with no or negligible impactsGreen: NoImpact on National HeritageAssetsG = Site is not on or adjacent to a SAMGreen: NoWill allocation impact Will allocation impact upon a Scheduled Ancient Monument (SAM)?G = Site is not on or adjacent to a SAMGreen: No		linigation	
and character of Green Belt villages (SCDC only)Image is a strongly rural characterdistance between the City and Grantchester but could be mitigated.A landscape which has a strongly rural characterR = Significant negative impacts incapable of satisfactory mitigationRed: The strongly rural landscape would be negatively impacted.Overall conclusion on Green BeltRR = Very high and high impactsRed, Red: Development would be highly damaging to the setting of the city and have a negative impact on the setting of the city and have a negative impact on the Green corridor, Defining Character Area and quality landscape of Grantchester Meadows.Impact on national Nature Conservation Designations CriteriaPerformanceCommentsWould allocation impact upon a Site of Special Scientific Interest (SSSI)?G = Site is not near to an SSI with no or negligible impactsGreen: NoWill allocation impact Will allocation impact upon a Scheduled Ancient Monument (SAM)?PerformanceCommentsGreen: NoG = Site is not on or adjacent to a SAMGreen: No			
villages (SCDC only)and Grantchester but could be mitigated.A landscape which has a strongly rural characterR = Significant negative impacts incapable of satisfactory mitigationRed: The strongly rural landscape would be negatively impacted.Overall conclusion on Green BeltRR = Very high and high impactsRed, Red: Development would be highly damaging to the setting of the city and have a negative impact on the Green corridor, Defining Character Area and quality landscape of Grantchester Meadows.Impact on national Nature Conservation Designations Vould allocation impact upon a Site of Special Scientific Interest (SSSI)?PerformanceCommentsGriteriaPerformanceCommentsMull allocation impact Will allocation impact upon a Scheduled Ancient Monument (SAM)?PerformanceCommentsG = Site is not on or al scheduled Ancient Monument (SAM)?PerformanceComments		capable of partial mitigation	
A landscape which has a strongly rural characterR = Significant negative impacts incapable of satisfactory mitigationRed: The strongly rural landscape would be negatively impacted.Overall conclusion on Green BeltRR = Very high and high impactsRed, Red: Development would be highly damaging to the setting of the city and have a negative impact on the Green corridor, Defining Character Area and quality landscape of Grantchester Meadows.Impact on national Nature Conservation DesignationsG = Site is not near to an SSSI with no or negligible impactsGreen: NoWould allocation impact scientific Interest (SSSI)?G = Site is not near to an SSSI with no or negligible impactsGreen: NoImpact on National Heritage Will allocation impact Mil allocation impact (SAM)?PerformanceCommentsOriteriaPerformanceCommentsMil allocation impact (SAM)?G = Site is not nor a djacent to a SAMGreen: No			
A landscape which has a strongly rural characterR = Significant negative impacts incapable of satisfactory mitigationRed: The strongly rural landscape would be negatively impacted.Overall conclusion on Green BeltRR = Very high and high impactsRed, Red: Development would be highly damaging to the setting of the city and have a negative impact on the Green corridor, Defining Character Area and quality landscape of Grantchester Meadows.Impact on national Nature Conservation Designations CriteriaComments G = Site is not near to an SSSI with no or negligible impactsGreen: NoWould allocation impact upon a Site of Special Scientific Interest (SSSI)?G = Site is not near to an SSSI with no or negligible impactsGreen: NoWill allocation impact Will allocation impact upon a Scheduled Ancient Monument (SAM)?G = Site is not on or adjacent to a SAMGreen: No			
Overall conclusion on Green BeltRR = Very high and high impactsRed, Red: Development would be highly damaging to the setting of the city and have a negative impact on the Green corridor, Defining Character Area and quality landscape of Grantchester Meadows.Impact on national Nature Conservation DesignationsCommentsCommentsCriteriaPerformanceCommentsWould allocation impact upon a Site of Special Scientific Interest (SSSI)?SSI with no or negligible impactsGreen: NoImpact on National Heritage AssetsAssetsCommentsCriteriaPerformanceCommentsWill allocation impact upon a Scheduled Ancient Monument (SAM)?G = Site is not on or adjacent to a SAMGreen: No	A landscape which has a	R = Significant negative	
Overall conclusion on Green BeltRR = Very high and high impactsRed, Red: Development would be highly damaging to the setting of the city and have a negative impact on the Green corridor, Defining Character Area and quality landscape of Grantchester Meadows.Impact on national Nature Conservation DesignationsCommentsCriteriaPerformanceCommentsWould allocation impact upon a Site of Special Scientific Interest (SSSI)?G = Site is not near to an sSSI with no or negligible impactsGreen: NoImpact on National Heritage AssetsAssetsCriteriaPerformanceCommentsWill allocation impact upon a Scheduled Ancient Monument (SAM)?G = Site is not on or adjacent to a SAMGreen: No	strongly rural character		
Green Beltimpactswould be highly damaging to the setting of the city and have a negative impact on the Green corridor, Defining Character Area and quality landscape of Grantchester Meadows.Impact on national Nature Conservation DesignationsCommentsCriteriaPerformanceCommentsWould allocation impact upon a Site of Special Scientific Interest (SSSI)?G = Site is not near to an SSSI with no or negligible impactsGreen: NoImpact on National HeritageAssetsCommentsCriteriaPerformanceCommentsWill allocation impact upon a Scheduled Ancient Monument (SAM)?G = Site is not on or adjacent to a SAMGreen: No		satisfactory mitigation	negatively impacted.
Green Beltimpactswould be highly damaging to the setting of the city and have a negative impact on the Green corridor, Defining Character Area and quality landscape of Grantchester Meadows.Impact on national Nature Conservation DesignationsCommentsCriteriaPerformanceCommentsWould allocation impact upon a Site of Special Scientific Interest (SSSI)?G = Site is not near to an SSSI with no or negligible impactsGreen: NoImpact on National HeritageAssetsCommentsCriteriaPerformanceCommentsWill allocation impact upon a Scheduled Ancient Monument (SAM)?G = Site is not on or adjacent to a SAMGreen: No			
Green Beltimpactswould be highly damaging to the setting of the city and have a negative impact on the Green corridor, Defining Character Area and quality landscape of Grantchester Meadows.Impact on national Nature Conservation DesignationsCommentsCriteriaPerformanceCommentsWould allocation impact upon a Site of Special Scientific Interest (SSSI)?G = Site is not near to an SSSI with no or negligible impactsGreen: NoImpact on National HeritageAssetsCommentsCriteriaPerformanceCommentsWill allocation impact upon a Scheduled Ancient Monument (SAM)?G = Site is not on or adjacent to a SAMGreen: No			
Green Beltimpactswould be highly damaging to the setting of the city and have a negative impact on the Green corridor, Defining Character Area and quality landscape of Grantchester Meadows.Impact on national Nature Conservation DesignationsCommentsCriteriaPerformanceCommentsWould allocation impact upon a Site of Special Scientific Interest (SSSI)?G = Site is not near to an SSSI with no or negligible impactsGreen: NoImpact on National HeritageAssetsCommentsCriteriaPerformanceCommentsWill allocation impact upon a Scheduled Ancient Monument (SAM)?G = Site is not on or adjacent to a SAMGreen: No			
Impact on national Nature Conservation Designationsto the setting of the city and have a negative impact on the Green corridor, Defining Character Area and quality landscape of Grantchester Meadows.Impact on national Nature Conservation DesignationsCommentsCriteriaPerformanceCommentsWould allocation impact upon a Site of Special Scientific Interest (SSSI)?G = Site is not near to an SSSI with no or negligible impactsGreen: NoImpact on National Heritage Vill allocation impact upon a Scheduled Ancient Monument (SAM)?PerformanceComments			· · · · · · · · · · · · · · · · · · ·
have a negative impact on the Green corridor, Defining Character Area and quality landscape of Grantchester Meadows.Impact on national Nature Conservation DesignationsCharacter Area and quality landscape of Grantchester Meadows.CriteriaPerformanceCommentsWould allocation impact upon a Site of Special Scientific Interest (SSSI)?G = Site is not near to an sSSI with no or negligible impactsGreen: NoImpact on National Heritage AssetsCommentsCriteriaPerformanceCommentsWill allocation impact upon a Scheduled Ancient Monument (SAM)?G = Site is not on or adjacent to a SAMGreen: No	Green Belt	impacts	
Impact on national Nature Conservation DesignationsCharacter Area and quality landscape of Grantchester Meadows.Impact on national Nature Conservation DesignationsCommentsCriteriaPerformanceCommentsWould allocation impact upon a Site of Special Scientific Interest (SSSI)?G = Site is not near to an SSSI with no or negligible impactsGreen: NoImpact on National Heritage AssetsCommentsCriteriaPerformanceCommentsWill allocation impact upon a Scheduled Ancient Monument (SAM)?G = Site is not on or adjacent to a SAMGreen: No			•
Impact on national Nature Conservation DesignationsCharacter Area and quality landscape of Grantchester Meadows.Impact on national Nature Conservation DesignationsCriteriaCriteriaPerformanceCommentsWould allocation impact upon a Site of Special Scientific Interest (SSSI)?G = Site is not near to an sSSI with no or negligible impactsGreen: NoImpact on National Heritage AssetsCommentsCriteriaPerformanceCommentsWill allocation impact upon a Scheduled Ancient Monument (SAM)?G = Site is not on or adjacent to a SAMGreen: No			
Impact on national Nature Conservation DesignationsIandscape of Grantchester Meadows.CriteriaPerformanceCommentsWould allocation impact upon a Site of Special Scientific Interest (SSSI)?G = Site is not near to an SSSI with no or negligible impactsGreen: NoImpact on National Heritage CriteriaPerformanceCommentsCriteriaPerformanceCommentsWill allocation impact upon a Scheduled Ancient Monument (SAM)?G = Site is not on or adjacent to a SAMGreen: No			
Impact on national Nature Conservation DesignationsCriteriaPerformanceCommentsWould allocation impactG = Site is not near to an SSSI with no or negligible impactsGreen: NoUpon a Site of Special Scientific Interest (SSSI)?SSSI with no or negligible impactsGreen: NoImpact on National Heritage CriteriaPerformanceCommentsOriteriaPerformanceCommentsWill allocation impact upon a Scheduled Ancient Monument (SAM)?G = Site is not on or a SAMGreen: No			landscape of Grantchester
CriteriaPerformanceCommentsWould allocation impactG = Site is not near to an SSSI with no or negligible impactsGreen: NoImpact on National HeritageAssetsCriteriaPerformanceCommentsWill allocation impact upon a Scheduled Ancient Monument (SAM)?G = Site is not on or a SAMGreen: No			Meadows.
Would allocation impact upon a Site of Special Scientific Interest (SSSI)?G = Site is not near to an SSSI with no or negligible impactsGreen: NoImpact on National HeritageAssetsCriteriaPerformanceCommentsWill allocation impact upon a Scheduled Ancient Monument (SAM)?G = Site is not on or a SAMGreen: No	· · · · · · · · · · · · · · · · · · ·		Comments
upon a Site of Special Scientific Interest (SSSI)?SSSI with no or negligible impactsImpact on National Heritage AssetsCriteriaPerformanceWill allocation impact upon a Scheduled Ancient Monument (SAM)?G = Site is not on or a SAM			
Scientific Interest (SSSI)?impactsImpact on National Heritage AssetsCriteriaCriteriaPerformanceCommentsWill allocation impact upon a Scheduled Ancient Monument (SAM)?G = Site is not on or a SAMGreen: No			
CriteriaPerformanceCommentsWill allocation impact upon a Scheduled Ancient Monument (SAM)?G = Site is not on or adjacent to a SAMGreen: No	Scientific Interest (SSSI)?	impacts	
Will allocation impact upon a Scheduled AncientG = Site is not on or adjacent to a SAMGreen: NoMonument (SAM)?Green: NoGreen: No			
a Scheduled Ancient adjacent to a SAM Monument (SAM)?			
Monument (SAM)?			
Would development impact G = Site does not contain or Green: No	Would development impact	G = Site does not contain or	Green: No

upon Listed Buildings?	adjoin such buildings, and	
	there is no impact to the	
	setting of such buildings	
Part B: Deliverability and Vi		Commente
Criteria Is the site allocated or safeguarded in the Minerals and Waste LDF?	Performance G = Site is not within an allocated or safeguarded area.	Comments Green: Site is not allocated / identified or a mineral or waste management use through the adopted
		Minerals and Waste Core Strategy or Site Specific Proposals Plan. It does not fall within a Minerals Safeguarding Area; a Waste Water Treatment Works or Transport Zone Safeguarding Area; or a Minerals or Waste Consultation Area.
Is the site located within the Cambridge Airport Public Safety Zone (PSZ) or Safeguarding Zone?	A = Site or part of site within the SZ	Amber: Air Safeguarding Area – Half of site no buildings, structures and works exceeding 15m and a constraint of 45m in height on the remainder of site.
Is there a suitable access to the site?	R = No	Red: The site has no direct access to the adopted public highway; South Green Road is private and unsuitable for intensification in its current form.
Would allocation of the site have a significant impact on the local highway capacity?	A = Insufficient capacity. Negative effects capable of appropriate mitigation.	Amber: Insufficient capacity. Negative effects capable of appropriate mitigation.
		This site is of a scale that would trigger the need for a Transportation Assessment (TA) and Travel Plan (TP), regardless of the need for a full Environmental Impact Assessment.
		S106 contributions and mitigation measures will be required where appropriate. Any Cambridge Area Transport Strategy or other plans will also need to be taken into account.
		This site is of a scale that

		 would trigger the need for a Transportation Assessment (TA) and Travel Plan (TP), regardless of the need for a full Environmental Impact Assessment. The site should only be considered in conjunction with Sites 895 and 896 to mitigate access problems. The size of development
		would require modifications to Granchester Road and would result in the nature of the road changing significantly.
Would allocation of the site have a significant impact on the strategic road network capacity?	A = Insufficient capacity. Negative effects capable of appropriate mitigation.	Amber: Insufficient capacity. Negative effects capable of appropriate mitigation.
		With regard to the A14 the Department for Transport announced in July that the A14 improvement scheme has been added to the national roads programme. Design work is underway on a scheme that will incorporate a Huntingdon Southern Bypass, capacity enhancements along the length of the route between Milton Interchange to the North of Cambridge and Huntingdon, and the construction of parallel local access roads to enable the closure of minor junctions onto the A14. The main impact, in relation to Grange Farm and other potential Local Plan sites, is that existing capacity constraints on the A14 between Cambridge and Huntingdon will be removed. The funding package and delivery programme for the scheme is still to be confirmed, and major development in the Cambridge area, which will

		benefit from the enhanced capacity, will undoubtedly be required to contribute towards the scheme costs, either directly or through the Community Infrastructure Levy. The earliest construction start would be 2018, with delivery by the mid-2020s being possible.
Is the site part of a larger site and could it prejudice development of any strategic sites?	A = Some impact	Amber: Yes, the site is part of a group of playing field sites.
Are there any known legal issues/covenants that could constrain development of the site?	R = Yes	Red: Yes, promoter is not landowner.
Timeframe for bringing the site forward for development?	R = Beyond 2031 (beyond plan period)	Red: No evidence of landowner intentions.
Would development of the site require significant new / upgraded utility infrastructure?	A = Yes, significant upgrades likely to be required, constraints capable of appropriate mitigation	Amber: Improved utilities required. The developer will need to liaise with the relevant service provider/s to determine the appropriate utility infrastructure provision.
Would development of the site be likely to require new education provision?	A = School capacity not sufficient, constraints can be appropriately mitigated	Amber: County Education comments awaited. Expect appropriate education provision to be made. For smaller sites this is likely to be off site.

Level 2		
Accessibility to existing ce	ntres and services	
Criteria	Performance	Comments
How far is the site from the nearest District or Local centre?	A = 400-800m	Amber: Approximately 60% of the site is within 400m and the remainder within 400-800m (as the crow flies) of the Local Centre Grantchester Street, Newnham.
How far is the nearest	R = >800m	Red: Site is over 800m from
health centre or GP service		nearest health centre or GP
in Cambridge?		service.
Would development lead to	G = Development would not	Green: No

a loss of community facilities?	lead to the loss of any community facilities or	
	appropriate mitigation	
How well would the development on the site integrate with existing communities?	A = Adequate scope for integration with existing communities	Amber: Adequate scope to integrate with existing communities through good design
How far is the nearest secondary school?	A = 1-3km	Amber: Site is between 1 and 3km from nearest secondary school.
How far is the nearest primary school?	City preference:	Amber: Site is between 400 and 800m from nearest
	A = 400-800m	primary school, Newnham Croft.
	SCDC:	
	G = <1km or non housing	
Would development protect the shopping hierarchy, supporting the vitality and viability of Cambridge, Town, District and Local Centres?	G = No effect or would support the vitality and viability of existing centres	Green: The site is too small to support a new Local Centre. The nearest Local Centre is Grantchester Street, Newnham. Additional population at this site may help to further support this relatively small Local Centre.
Accessibility to outdoor fac		
Criteria	Performance	Comments
Would development result in the loss of land protected by Cambridge Local Plan policy 4/2 or South Cambridgeshire Development Control policy SF/9? (excluding land which is protected only because of its Green Belt status).	R=Yes	Red: Identified in City Council Open Space & Recreation Strategy and 2006 Local Plan as protected open space and of environmental importance
If the site is protected open space can the open space be replaced according to CLP Local Plan policy 4/2 Protection of Open Space or South Cambridgeshire Development Control policy SF/9 (for land in South Cambridgeshire)?	R=No	Red: Any future development would need to satisfactorily incorporate the environmentally sensitive protected open space or demonstrate it can be reprovided elsewhere in an appropriate manner.
If the site does not involve any protected open space would development of the site be able to increase the quantity and quality of publically accessible open space /outdoor sports facilities and	R= No, the site by virtue of its size is not able to provide the minimum standard of OS.	Loss of Protected Open Space (land protected by Local Plan Policy 4/2)

achieve the minimum standards of onsite public open space provision?		
Supporting Economic Grov	Performance	Comments
How far is the nearest main employment centre?	G = <1km or allocation is for or includes a significant element of employment or is for another non- residential use	Green: Site is within 1km of an employment centre
Would development result in the loss of employment land identified in the Employment Land Review?	G = No loss of employment land / allocation is for employment development	Green: Development would not lead to the loss of employment land identified in the Employment Land Review
Would allocation result in development in deprived areas of Cambridge?	A = Not within or adjacent to the 40% most deprived Super Output Areas within Cambridge according to the Index of Multiple Deprivation 2010.	Amber: Site in Newnham LSOA 7984: 4.61 and adjacent to Newnham LSOA 7985: 5.07
Sustainable Transport		
Criteria	Performance	Comments
What type of public transport service is accessible at the edge of the site?	R = Service does not meet the requirements of a high quality public transport (HQPT)	Red: No high quality bus services within 400m, so the site does not meet the Local Plan (Policy 8/7) definition of high quality public transport.
How far is the site from an existing or proposed train station?	R = >800m	Red: More than 800m.
What type of cycle routes are accessible near to the site?	G = Quiet residential street speed below 30mph, cycle lane with 1.5m minimum width, high quality off-road path e.g. cycleway adjacent to guided busway.	Green: Links to quiet residential streets
SCDC Would development reduce the need to travel and promote sustainable transport choices:	GG = Score 19-24 from 4 criteria below	Total Score = 20
SCDC Sub-indicator: Distance to a bus stop / rail	Within 400m (6)	Newnham, Selwyn Road

۱,
lge,
-
e to
M11
nt
the
rom
nent
t of
m
uire
ut
be
sky
olic
cts
ion
own
rial
site.

wells, boreholes and springs) are used for public drinking water supply. These zones show the risk of contamination from any activities that might cause	
pollution in the area.	

Protecting the townscape and historic environment (Landscape addressed by Green Belt criteria)		
Criteria	Performance	Comments
Would allocation impact upon a historic park/garden?	G = Site does not contain or adjoin such areas, and there is no impact to the setting of such areas	Green: No
Would development impact upon a Conservation Area?	A = Site contains, is adjacent to, or within the setting of such an area with potential for negative impacts capable of appropriate mitigation	Amber: Yes, in the Newnham Croft Conservation Area.
Would development impact upon buildings of local interest (Cambridge only)	G = Site does not contain or adjoin such buildings, and there is no impact to the setting of such buildings	Green: No
Would development impact upon archaeology?	A = Known archaeology on site or in vicinity	Amber: National Grid Reference 543990 257080. River Cam terraces along the Barton Road and Newnham are host to late prehistoric to Saxon settlement (Monuments in Cambridge eg MCB15026, MCB16190). A moated medieval site is loated at Dumpling Farm (MCB11422) and the watercourses from it connect to the Cam. A programme of archaeological works should be undertaken prior to the submission of any planning application.

Making Efficient Use of Land		
Criteria	Performance	Comments
Would development lead to the loss of the best and most versatile agricultural land?	G = Neutral. Development would not affect grade 1 and 2 land.	Green: Site on urban land.

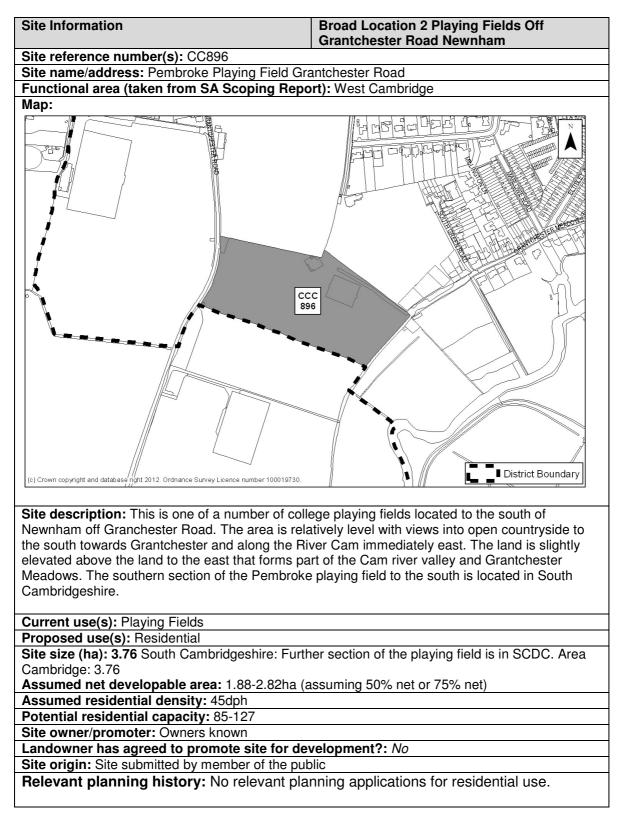
Mould dovelopment make	R = No	Red: No
Would development make use of previously developed	R = NO	Red: No
land (PDL)? (CITY)		
Would development make	A=No	Amber: No
use of previously developed	A=110	Amber, No
land (PDL)? (SCDC)		
Biodiversity and Green Infra	astructure	
Criteria	Performance	Comments
Would development impact	A = Contains or is adjacent	Amber: Site opposite
upon a locally designated	to an existing site and	Skater's Meadow Group
wildlife site i.e. (Local	impacts capable of	County Wildlife Site and
Nature Reserve, County	appropriate mitigation	River Cam County Wildlife
Wildlife Site, City Wildlife		Site.
Site)		
Does the site offer	A = No significant	Amber: Site sits in riparian
opportunity for green	opportunities or loss of	habitats running south
infrastructure delivery?	existing green infrastructure	along the River Cam out of
	capable of appropriate	the City centre. Current
	mitigation	playing fields offer a
		transition between the
		urban form and mixed
		arable and pasture
		farmland. Existing public footpath to Granchester
		Meadows and Byron's
		Pool Local Nature Reserve
		could be enhanced.
Would development reduce	A = Development would	Amber: Boundary features
habitat fragmentation,	have a negative impact on	of playing fields often form
enhance native species,	existing features or network	useful corridors for
and help deliver habitat	links but capable of	foraging and dispersing
restoration (helping to	appropriate mitigation	mammals, birds and
achieve Biodiversity Action		invertebrates. Proposals
Plan targets?)		should seek to retain
		mature trees, hedgerows
And the sup t		and areas of scrub.
Are there trees on site or	G = Site does not contain or	Green: Site does not
immediately adjacent	adjoin any protected trees	contain or adjoin any
protected by a Tree Preservation Order (TPO)?		protected trees
Any other information not c	aptured above?	
Conclusions		
Cross site comparison		
Level 1 Conclusion (after	R = Significant constraints	Red:
allowing scope for	or adverse impacts	- Very significant impact on
mitigation)		Green Belt purposes
		- No evidence of
		landowner intention to
		develop
		- Inadequate vehicular
		access
Level 2 Conclusion (after allowing scope for	R = Significant constraints or adverse impacts	Red: - Site is further than 800m

mitigation)		from a health centre/GP and its small size would mean it could not provide for new health facilities on site. - It is not accessible to high quality public transport. -Development would result in the loss of a playing field designated as public open space. This open space would have to be satisfactorily replaced elsewhere.
Overall Conclusion	R = Site with no significant development potential (significant constraints and adverse impacts)	Red: Site with no significant development potential (significant constraints and adverse impacts)
Viability feedback (from consultants)	R = Unlikely to be viable, A = May be viable G = Likely to be viable	Sites ranked A or G will be taken forward for viability assessment by consultants

Cambridge City Council / South Cambridgeshire District Council

To be accompanied by a table which identifies how it provides /encompasses both LPA's SA and SHLAA assessments. Text in italics are officer prompts to be deleted on completion.

Green Belt Site and Sustainability Appraisal Assessment Proforma



Level 1 Part A: Strategic Considerations		
Conformity with the Council's Sustainable Development Strategy (SDS)		
Criteria	Performance (fill with relevant colour R G B or RR R A G GG etc and retain only chosen score text)	Comments
Is the site within an area that has been identified as suitable for development in the SDS?	R = No G = Yes	
Flood Risk		
Criteria	Performance	Comments
Is site within a flood zone?	G = Flood risk zone 1	Green: The location lies entirely within Flood Risk Zone 1 (the lowest level of river flood risk).
Is site at risk from surface water flooding?	G = Low risk	Green: No surface water issues
Green Belt		
Criteria	Performance	Comments
What effect would the development of this site have on Green Belt purposes, and other matters important to the special character of Cambridge and setting?	See below	Site is immediately adjacent to a Defining Character Area and Green corridor (River Cam)
To preserve the unique character of Cambridge as a compact and dynamic City with a thriving historic core	Distance from edge of the defined City Centre in Kilometres to approximate centre of site is under 2.5 Km	Green: The west edge of Cambridge is important because it demonstrates compactness. However development in this location would do little to increase distance from edge to centre.
To prevent communities in the environs of Cambridge from merging into one another and with the City.	R = Significant negative impacts	Red: Development would move the urban edge closer to Grantchester.
To maintain and enhance the quality of the setting of Cambridge	RR = Very high and high impacts	Red, red: The setting of the City and edge of Newnham/Grantchester Meadows would be significantly negatively affected by developing close to the River Cam corridor.
Key views of Cambridge / Important views	R = Significant negative impact from loss or degradation of views.	Red: Significant negative impact on views from Grantchester Meadows footpath and Grantchester Road.

Soft green edge to the City	R = Existing high quality	Red: the existing soft green
	edge, significant negative	edge would be negatively
	impacts incapable of	impacted by development
	mitigation.	and would be problematic to
		mitigate particularly as it is
		a site surrounded by rural
		landscape.
Distinctive urban edge	R = Existing high quality	Red: Grantchester
	edge, significant negative	Meadows is a distinctive
	impacts incapable of	City edge with high historic,
	mitigation.	cultural and environmental
		value. Development would
		have a significant negative
Green corridore popetrating	R = Significant negative	impact. Red: Significant negative
Green corridors penetrating into the City	impact from loss of land	impact on Green (river)
Into the Oity	forming part of a green	Corridor.
	corridor, incapable of	
	mitigation	
The distribution, physical	R = Significant negative	Red: Development would
separation, setting, scale	impacts incapable of	decrease distance from City
and character of Green Belt	satisfactory mitigation	to Granchester.
villages (SCDC only)		
A landscape which has a	R = Significant negative	Red: The strongly rural
strongly rural character	impacts incapable of	landscape would be
	satisfactory mitigation	negatively impacted.
Overall conclusion on	RR = Very high and high	Red, Red: Development
Green Belt		would be highly damaging
	impacts	would be highly damaging to the setting of the city and
		to the setting of the city and have a negative impact on
		to the setting of the city and have a negative impact on the Green corridor, Defining
		to the setting of the city and have a negative impact on the Green corridor, Defining Character Area and quality
		to the setting of the city and have a negative impact on the Green corridor, Defining Character Area and quality landscape of Grantchester
Green Belt	impacts	to the setting of the city and have a negative impact on the Green corridor, Defining Character Area and quality
Green Belt Impact on national Nature (impacts Conservation Designations	to the setting of the city and have a negative impact on the Green corridor, Defining Character Area and quality landscape of Grantchester Meadows.
Green Belt Impact on national Nature (Criteria	impacts Conservation Designations Performance	to the setting of the city and have a negative impact on the Green corridor, Defining Character Area and quality landscape of Grantchester Meadows.
Green Belt Impact on national Nature (Criteria Would allocation impact	impacts Conservation Designations Performance G = Site is not near to an	to the setting of the city and have a negative impact on the Green corridor, Defining Character Area and quality landscape of Grantchester Meadows.
Green Belt Impact on national Nature (Criteria Would allocation impact upon a Site of Special	impacts Conservation Designations Performance G = Site is not near to an SSSI with no or negligible	to the setting of the city and have a negative impact on the Green corridor, Defining Character Area and quality landscape of Grantchester Meadows.
Green Belt Impact on national Nature (Criteria Would allocation impact	impacts Conservation Designations Performance G = Site is not near to an SSSI with no or negligible impacts	to the setting of the city and have a negative impact on the Green corridor, Defining Character Area and quality landscape of Grantchester Meadows.
Green Belt Impact on national Nature (Criteria Would allocation impact upon a Site of Special Scientific Interest (SSSI)?	impacts Conservation Designations Performance G = Site is not near to an SSSI with no or negligible impacts	to the setting of the city and have a negative impact on the Green corridor, Defining Character Area and quality landscape of Grantchester Meadows.
Green Belt Impact on national Nature (Criteria Would allocation impact upon a Site of Special Scientific Interest (SSSI)? Impact on National Heritage	impacts Conservation Designations Performance G = Site is not near to an SSSI with no or negligible impacts e Assets	to the setting of the city and have a negative impact on the Green corridor, Defining Character Area and quality landscape of Grantchester Meadows. Comments Green: No
Green Belt Impact on national Nature (Criteria Would allocation impact upon a Site of Special Scientific Interest (SSSI)? Impact on National Heritage Criteria	impacts Conservation Designations Performance G = Site is not near to an SSSI with no or negligible impacts e Assets Performance	to the setting of the city and have a negative impact on the Green corridor, Defining Character Area and quality landscape of Grantchester Meadows. Comments Green: No
Green Belt Impact on national Nature (Criteria Would allocation impact upon a Site of Special Scientific Interest (SSSI)? Impact on National Heritage Criteria Will allocation impact upon a Scheduled Ancient Monument (SAM)?	impacts Conservation Designations Performance G = Site is not near to an SSSI with no or negligible impacts e Assets Performance G = Site is not on or adjacent to a SAM	to the setting of the city and have a negative impact on the Green corridor, Defining Character Area and quality landscape of Grantchester Meadows. Comments Green: No Comments Green: Site is not on or adjacent to a SAM
Green Belt Impact on national Nature (Criteria Would allocation impact upon a Site of Special Scientific Interest (SSSI)? Impact on National Heritage Criteria Will allocation impact upon a Scheduled Ancient Monument (SAM)? Would development impact	impacts Conservation Designations Performance G = Site is not near to an SSSI with no or negligible impacts Performance G = Site is not on or adjacent to a SAM G = Site does not contain or	to the setting of the city and have a negative impact on the Green corridor, Defining Character Area and quality landscape of Grantchester Meadows. Comments Green: No Comments Green: No Green: Site is not on or adjacent to a SAM Green: Site does not
Green Belt Impact on national Nature (Criteria Would allocation impact upon a Site of Special Scientific Interest (SSSI)? Impact on National Heritage Criteria Will allocation impact upon a Scheduled Ancient Monument (SAM)?	impacts Conservation Designations Performance G = Site is not near to an SSSI with no or negligible impacts Assets Performance G = Site is not on or adjacent to a SAM G = Site does not contain or adjoin such buildings, and	to the setting of the city and have a negative impact on the Green corridor, Defining Character Area and quality landscape of Grantchester Meadows. Comments Green: No Comments Green: No Green: Site is not on or adjacent to a SAM Green: Site does not contain or adjoin such
Green Belt Impact on national Nature (Criteria Would allocation impact upon a Site of Special Scientific Interest (SSSI)? Impact on National Heritage Criteria Will allocation impact upon a Scheduled Ancient Monument (SAM)? Would development impact	 impacts Conservation Designations Performance G = Site is not near to an SSSI with no or negligible impacts Assets Performance G = Site is not on or adjacent to a SAM G = Site does not contain or adjoin such buildings, and there is no impact to the 	to the setting of the city and have a negative impact on the Green corridor, Defining Character Area and quality landscape of Grantchester Meadows. Comments Green: No Comments Green: No Green: Site is not on or adjacent to a SAM Green: Site does not contain or adjoin such buildings, and there is no
Green Belt Impact on national Nature (Criteria Would allocation impact upon a Site of Special Scientific Interest (SSSI)? Impact on National Heritage Criteria Will allocation impact upon a Scheduled Ancient Monument (SAM)? Would development impact	impacts Conservation Designations Performance G = Site is not near to an SSSI with no or negligible impacts Assets Performance G = Site is not on or adjacent to a SAM G = Site does not contain or adjoin such buildings, and	to the setting of the city and have a negative impact on the Green corridor, Defining Character Area and quality landscape of Grantchester Meadows. Comments Green: No Comments Green: No Comments Green: Site is not on or adjacent to a SAM Green: Site does not contain or adjoin such buildings, and there is no impact to the setting of such
Green Belt Impact on national Nature (Criteria Would allocation impact upon a Site of Special Scientific Interest (SSSI)? Impact on National Heritage Criteria Will allocation impact upon a Scheduled Ancient Monument (SAM)? Would development impact upon Listed Buildings?	<pre>impacts impacts Conservation Designations Performance G = Site is not near to an SSSI with no or negligible impacts e Assets Performance G = Site is not on or adjacent to a SAM G = Site does not contain or adjoin such buildings, and there is no impact to the setting of such buildings</pre>	to the setting of the city and have a negative impact on the Green corridor, Defining Character Area and quality landscape of Grantchester Meadows. Comments Green: No Comments Green: No Green: Site is not on or adjacent to a SAM Green: Site does not contain or adjoin such buildings, and there is no
Green Belt Impact on national Nature (Criteria Would allocation impact upon a Site of Special Scientific Interest (SSSI)? Impact on National Heritage Criteria Will allocation impact upon a Scheduled Ancient Monument (SAM)? Would development impact upon Listed Buildings? Part B: Deliverability and V	impacts Conservation Designations Performance G = Site is not near to an SSSI with no or negligible impacts Assets Performance G = Site is not on or adjacent to a SAM G = Site does not contain or adjoin such buildings, and there is no impact to the setting of such buildings	to the setting of the city and have a negative impact on the Green corridor, Defining Character Area and quality landscape of Grantchester Meadows. Comments Green: No Comments Green: No Comments Green: Site is not on or adjacent to a SAM Green: Site does not contain or adjoin such buildings, and there is no impact to the setting of such buildings
Green Belt Impact on national Nature (Criteria Would allocation impact upon a Site of Special Scientific Interest (SSSI)? Impact on National Heritage Criteria Will allocation impact upon a Scheduled Ancient Monument (SAM)? Would development impact upon Listed Buildings? Part B: Deliverability and V Criteria	<pre>impacts impacts Conservation Designations Performance G = Site is not near to an SSSI with no or negligible impacts e Assets Performance G = Site is not on or adjacent to a SAM G = Site does not contain or adjoin such buildings, and there is no impact to the setting of such buildings iability Criteria Performance</pre>	to the setting of the city and have a negative impact on the Green corridor, Defining Character Area and quality landscape of Grantchester Meadows. Comments Green: No Comments Green: No Comments Green: Site is not on or adjacent to a SAM Green: Site does not contain or adjoin such buildings, and there is no impact to the setting of such buildings
Green Belt Impact on national Nature (Criteria Would allocation impact upon a Site of Special Scientific Interest (SSSI)? Impact on National Heritage Criteria Will allocation impact upon a Scheduled Ancient Monument (SAM)? Would development impact upon Listed Buildings? Part B: Deliverability and V	impacts Conservation Designations Performance G = Site is not near to an SSSI with no or negligible impacts Assets Performance G = Site is not on or adjacent to a SAM G = Site does not contain or adjoin such buildings, and there is no impact to the setting of such buildings	to the setting of the city and have a negative impact on the Green corridor, Defining Character Area and quality landscape of Grantchester Meadows. Comments Green: No Comments Green: No Comments Green: Site is not on or adjacent to a SAM Green: Site does not contain or adjoin such buildings, and there is no impact to the setting of such buildings

and Waste LDF?	area.	waste management use
		through the adopted
		Minerals and Waste Core
		Strategy or Site Specific
		Proposals Plan. It does not
		fall within a Minerals
		Safeguarding Area; a
		Waste Water Treatment
		Works (WWTW) or
		Transport Zone
		Safeguarding Area; or a
		Minerals or Waste
le the site leasted within the	A Cite or port of site within	Consultation Area.
Is the site located within the	A = Site or part of site within	Amber: Air Safeguarding Area - No erection of
Cambridge Airport Public Safety Zone (PSZ) or	the SZ	buildings, structures and
Safeguarding Zone?		works exceeding 150ft
Saleguarding Zone :		(45.7m) in height
Is there a suitable access to	A = Yes, with mitigation	Amber: County Highways:
the site?	A – Tes, with mitigation	The size of the proposed
		development would require
		modifications to
		Grantchester Road and
		would result in the nature of
		the road changing
		significantly.
Would allocation of the site	A = Insufficient capacity.	Amber: Insufficient capacity.
have a significant impact on	Negative effects capable of	Negative effects capable of
the local highway capacity?	appropriate mitigation.	appropriate mitigation.
		This site is of a scale that
		This site is of a scale that
		would trigger the need for a
		Transportation Assessment (TA) and Travel Plan (TP),
		regardless of the need for a
		full Environmental Impact
		Assessment.
		S106 contributions and
		mitigation measures will be
		required where appropriate.
		Any Cambridge Area
		Transport Strategy or other
		plans will also need to be taken into account.
		The size of the proposed
		development would require
		modifications to
		Grantchester Road and
		would result in the nature of the road changing
		significantly.
		e.g.moanty.

		The site should only be
		considered in conjunction
		with Sites 895 and 897 to
		mitigate access problems.
Would allocation of the site	A = Insufficient capacity.	Amber: Insufficient capacity.
have a significant impact on	Negative effects capable of	Negative effects capable of
the strategic road network	appropriate mitigation.	appropriate mitigation.
capacity?		11 1 3
		With regard to the A14 the
		Department for Transport
		announced in July that the
		A14 improvement scheme
		has been added to the
		national roads programme.
		Design work is underway on
		a scheme that will
		incorporate a Huntingdon
		Southern Bypass, capacity enhancements along the
		length of the route between
		Milton Interchange to the
		North of Cambridge and
		Huntingdon, and the
		construction of parallel local
		access roads to enable the
		closure of minor junctions
		onto the A14. The main
		impact, in relation to
		Grange Farm and other
		potential Local Plan sites, is that existing capacity
		constraints on the A14
		between Cambridge and
		Huntingdon will be
		removed. The funding
		package and delivery
		programme for the scheme
		is still to be confirmed, and
		major development in the
		Cambridge area, which will
		benefit from the enhanced
		capacity, will undoubtedly
		be required to contribute
		towards the scheme costs, either directly or through the
		Community Infrastructure
		Levy. The earliest
		construction start would be
		2018, with delivery by the
		mid-2020s being possible.
Is the site part of a larger	A = Some impact	Amber: Yes, the site is part
site and could it prejudice		of a group of playing field
development of any		sites.
strategic sites?		

Are there any known legal issues/covenants that could constrain development of the site?	R = Yes	Red: Yes promoter is not landowner
Timeframe for bringing the site forward for development?	R = Beyond 2031 (beyond plan period)	Red: No evidence of landowner intentions
Would development of the site require significant new / upgraded utility infrastructure?	A = Yes, significant upgrades likely to be required, constraints capable of appropriate mitigation	Amber: Improved utilities required. The developer will need to liaise with the relevant service provider/s to determine the appropriate utility infrastructure provision.
Would development of the site be likely to require new education provision?	A = School capacity not sufficient, constraints can be appropriately mitigated	Amber: County Education comments awaited. Expect appropriate education provision to be made. For smaller sites this is likely to be off site.

Level 2		
Accessibility to existing centres and services		
Criteria	Performance	Comments
How far is the site from the nearest District or Local centre?	A = 400-800m	Amber: The site is within 400-800m (as the crow flies) of the Local Centre Grantchester Street, Newnham.
How far is the nearest health centre or GP service in Cambridge?	R = >800m	Red: Site is over 800m from nearest health centre or GP service.
Would development lead to a loss of community facilities?	G = Development would not lead to the loss of any community facilities or appropriate mitigation possible	Green: No loss of community facilities
How well would the development on the site integrate with existing communities?	A = Adequate scope for integration with existing communities	Amber: Adequate scope to integrate with existing communities through good design
How far is the nearest secondary school?	A = 1-3km	Amber: Site is between 1 and 3km from nearest secondary school.
How far is the nearest primary school?	City preference: A = 400-800m SCDC:	Amber: Site is between 400 and 800m from nearest primary school, Newnham Croft.
	G = <1km or non housing allocation or site large enough to provide new	

	school	
Would development protect the shopping hierarchy, supporting the vitality and viability of Cambridge, Town, District and Local Centres?	G = No effect or would support the vitality and viability of existing centres	Green: The site is too small to support a new Local Centre. The nearest Local Centre is Grantchester Street, Newnham. Additional population at this site may help to further support this relatively small Local Centre.
Accessibility to outdoor fac	ilities and green spaces	
Criteria	Performance	Comments
Would development result in the loss of land protected by Cambridge Local Plan policy 4/2 or South Cambridgeshire Development Control policy SF/9? (excluding land which is protected only because of its Green Belt status).	R=Yes	Red: Identified in City Council Open Space & Recreation Strategy and 2006 Local Plan as protected open space and of environmental importance
If the site is protected open space can the open space be replaced according to CLP Local Plan policy 4/2 Protection of Open Space or South Cambridgeshire Development Control policy SF/9 (for land in South Cambridgeshire)?	R=No	Red: Any future development would need to satisfactorily incorporate the environmentally sensitive protected open space or demonstrate it can be reprovided elsewhere in an appropriate manner.
If the site does not involve any protected open space would development of the site be able to increase the quantity and quality of publically accessible open space /outdoor sports facilities and achieve the minimum standards of onsite public open space provision?	R= No, the site by virtue of its size is not able to provide the minimum standard of OS.	Red: Loss of Protected Open Space (land protected by Local Plan Policy 4/2)
Supporting Economic Grow		
Criteria	Performance	Comments
How far is the nearest main employment centre?	G = <1km or allocation is for or includes a significant element of employment or is for another non- residential use	Green: Site is within 1km of an employment centre.
Would development result in the loss of employment land identified in the Employment Land Review?	G = No loss of employment land / allocation is for employment development	Green: Development would not lead to the loss of employment land identified in the Employment Land Review.
Would allocation result in	A = Not within or adjacent	Amber: Site in Newnham

development in deprived	to the 40% most deprived	LSOA 7984: 4.61 and
areas of Cambridge?	Super Output Areas within	adjacent to Barton LSOA 8225: 7.07
	Cambridge according to the	8225: 7.07
	Index of Multiple Deprivation 2010.	
Sustainable Transport	Deprivation 2010.	
Criteria	Performance	Comments
What type of public	R = Service does not meet	Red: No high quality bus
transport service is	the requirements of a high	services within 400m, so
accessible at the edge of	quality public transport	the site does not meet the
the site?	(HQPT)	Local Plan (Policy 8/7)
		definition of high quality
		public transport.
How far is the site from an	R = >800m	Red: More than 800m.
existing or proposed train		
station?		
What type of cycle routes	G = Quiet residential street	Green– links to quiet
are accessible near to the	speed below 30mph, cycle	residential streets, only if
site?	lane with 1.5m minimum	the link to Grantchester
	width, high quality off-road	Meadows through the car
	path e.g. cycleway adjacent	park is significantly
	to guided busway.	improved and future maintenance of the link
		agreed (otherwise Red).
SCDC Would development	GG = Score 19-24 from 4	Total Score = 20
reduce the need to travel	criteria below	
and promote sustainable		
transport choices:		
SCDC Sub-indicator:	Within 400m (6)	Newnham, Selwyn Road
Distance to a bus stop / rail		
station		
SCDC Sub-indicator:	60 minute service (2)	18 / 18A Service
Frequency of Public		
Transport		
SCDC Sub-Indicator:	20 minutes or less (6)	10 minutes – (Newnham,
Typical public transport		Selwyn Road – Cambridge, Drummer Street)
journey time to Cambridge City Centre		Drummer Street)
SCDC Sub-indicator:	Up to 5km (6)	1.16km ACF
Distance for cycling to City		
Centre		
Air Quality, pollution, contamination and noise		
Criteria	Performance	Comments
Is the site within or near to	G = >1000m of an AQMA,	Green: Will require Air
an AQMA, the M11 or the	M11, or A14	Quality Assessment due to
A14?		size.
		More than 1000m from M11
		and A14.
Would the development of	A = Adverse impact	Amber: Development may
the site result in an adverse		result in an adverse impact
impact/worsening of air		on the air quality. Further
quality? Are there potential noise	A = Adverse impacts	assessment is required. Amber: Frontage will be the
and vibration problems if	capable of adequate	noisiest part of the site from
	supable of adequate	noisiest part of the site holli

the site is developed, as a receptor or generator?	mitigation	the road. Noise assessment and potential noise mitigation needed.
		EH are unable to answer vibration and/or generator question at this stage. It will depend on development characteristics.
Are there potential light pollution problems if the site is developed, as a receptor or generator?	R = Significant adverse impacts incapable of appropriate mitigation	Green: From purely the residential amenity point of view the light impact from development would require assessment in the ES but could be fully mitigated.
		Other agencies should be consulted regarding the impact on wild life, night sky and the County Council regarding impact on public highways.
Are there potential odour problems if the site is developed, as a receptor or generator?	G = No adverse effects or capable of full mitigation	Green: No adverse effects
Is there possible contamination on the site?	G = Site not within or adjacent to an area with a history of contamination	Green: There are no known former or present industrial uses on and off the site.
Protecting Groundwater		
Criteria	Performance	Comments
Would development be within a source protection zone? Groundwater sources (e.g. wells, boreholes and springs) are used for public drinking water supply. These zones show the risk of contamination from any activities that might cause pollution in the area.	G = Not within SPZ1 or allocation is for greenspace	Green: Not within SPZ1

Protecting the townscape and historic environment (Landscape addressed by Green Belt criteria)		
Criteria	Performance	Comments
Would allocation impact upon a historic park/garden?	G = Site does not contain or adjoin such areas, and there is no impact to the setting of such areas	Green: Site does not contain or adjoin such areas
Would development impact upon a Conservation Area?	A = Site contains, is adjacent to, or within the setting of such an area with	Amber: The site is partly located within, and adjoins, the Newnham Croft

	potential for negative impacts capable of appropriate mitigation	Conservation Area. There will therefore for definite be impacts on the character and setting of this Conservation Area. The extent to which such impacts can be mitigated will be highly dependent on where any how any development is sites,
Would dovelopment impost	C. Site dece not contain or	whether any adjoining edge of city sites are further considered, and on detailed building and site design, including building height and form, as well as landscape design including buffers.
Would development impact upon buildings of local interest (Cambridge only)	G = Site does not contain or adjoin such buildings, and there is no impact to the setting of such buildings	Green: Site does not contain or adjoin such buildings, and there is no impact to the setting of such buildings
Would development impact upon archaeology?	A = Known archaeology on site or in vicinity	Amber: National Grid Reference: 543820 257010 R Cam terraces along the Barton Road and Newnham are host to late prehistoric to Saxon settlement. (Monuments in Cambridge - eg MCB15026, MCB16190). A moated medieval site is loated at Dumpling Farm (MCB11422) and the watercourses from it connect to the Cam. National Grid Reference: 543760 257190 River Cam terraces along the Barton Road and Newnham are host to late prehistoric to Saxon settlement (Monuments in Cambridge eg MCB15026, MCB16190). A moated medieval site is located at Dumpling Farm (MCB11422) and the watercourses from it connect to the Cam. A programme of archaeological works should be undertaken prior to the submission of any

planning application. A programme of archaeological works should be undertaken prior to the submission of any
planning application.

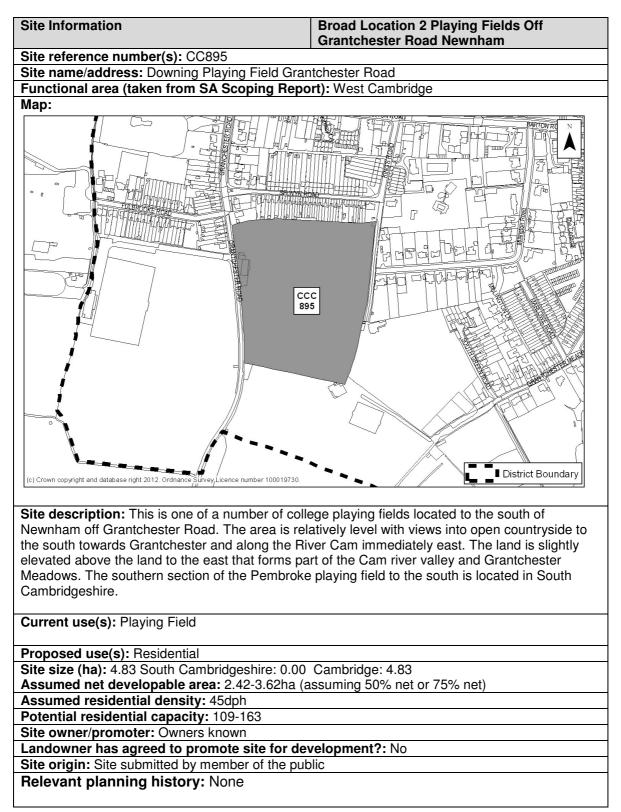
Making Efficient Use of Land		
Criteria	Performance	Comments
Would development lead to the loss of the best and most versatile agricultural land?	G = Neutral. Development would not affect grade 1 and 2 land.	Green: Site on urban land.
Would development make use of previously developed land (PDL)? (CITY)	R = No	Red: No
Would development make use of previously developed land (PDL)? (SCDC)	A=No	Amber: No
Biodiversity and Green Infra	astructure	
Criteria	Performance	Comments
Would development impact upon a locally designated wildlife site i.e. (Local Nature Reserve, County Wildlife Site, City Wildlife Site)	G = Does not contain, is not adjacent to or local area will be developed as greenspace	Green: Does not contain, is not adjacent to locally designated wildlife sites
Does the site offer opportunity for green infrastructure delivery?	A = No significant opportunities or loss of existing green infrastructure capable of appropriate mitigation	Amber: No significant opportunities or loss of existing green infrastructure capable of appropriate mitigation
Would development reduce habitat fragmentation, enhance native species, and help deliver habitat restoration (helping to achieve Biodiversity Action Plan targets?)	G = Development could have a positive impact by enhancing existing features and adding new features or network links	Green: Boundary features of playing fields often form useful corridors for foraging and dispersing mammals, birds and invertebrates. Proposals should seek to retain mature trees, hedgerows and areas of scrub. Opportunities for small scale woodland planting and creation of wetland features. Habitat links to adjoining countryside should be maintained and enhanced.
Are there trees on site or immediately adjacent protected by a Tree Preservation Order (TPO)?	G = Site does not contain or adjoin any protected trees	Green: Site does not contain or adjoin any protected trees

Any other information not	captured above?	
Conclusions		
Cross site comparison		
Level 1 Conclusion (after allowing scope for mitigation)	R = Significant constraints or adverse impacts	Red: - Very significant impact on Green Belt purposes - No evidence of landowner intention to develop
Level 2 Conclusion (after allowing scope for mitigation)	R = Significant constraints or adverse impacts	Red: - Site is further than 800m from a health centre/GP and its small size would mean it could not provide for new health facilities on site. - It is not accessible to high quality public transport. -Development would result in the loss of a playing field designated as public open space. This open space would have to be satisfactorily replaced elsewhere.
Overall Conclusion	R = Site with no significant development potential (significant constraints and adverse impacts)	Red: Site with no significant development potential (significant constraints and adverse impacts)
Viability feedback (from consultants)	R = Unlikely to be viable, A = May be viable G = Likely to be viable	Sites ranked A or G will be taken forward for viability assessment by consultants

Cambridge City Council / South Cambridgeshire District Council

To be accompanied by a table which identifies how it provides /encompasses both LPA's SA and SHLAA assessments. Text in italics are officer prompts to be deleted on completion.

Green Belt Site and Sustainability Appraisal Assessment Proforma



Level 1 Part A: Strategic Considerations		
Conformity with the Council	il's Sustainable Development	t Strategy (SDS)
Criteria	Performance (fill with relevant colour R G B or RR R A G GG etc and retain only chosen score text)	Comments
Is the site within an area that has been identified as suitable for development in the SDS?	R = No G = Yes	
Flood Risk	-	
Criteria	Performance	Comments
Is site within a flood zone?	G = Flood risk zone 1	Green: The location lies entirely within Flood Risk Zone 1 (the lowest level of river flood risk).
Is site at risk from surface water flooding?	A = Medium risk	Amber: Fairly significant amount of surface water flooding towards the south east of the site. Careful mitigation required which could impact on achievable site densities as greater level of green infrastructure required
Green Belt		
Criteria	Performance	Comments
What effect would the development of this site have on Green Belt purposes, and other matters important to the special character of Cambridge and setting?	See below	Edge of city site adjacent to low density established development. Area is discreet and could accommodate a low density, 2-storey development. Development would extend the envelop of Newnham to the south and would need a strong landscape buffer along southern and western edges.
To preserve the unique character of Cambridge as a compact and dynamic City with a thriving historic core	Distance from edge of the defined City Centre in Kilometres to approximate centre of site is under 2.5Km	Green: The west edge of Cambridge is important because it demonstrates compactness. However development in this location would do little to increase distance from edge to centre.
To prevent communities in the environs of Cambridge from merging into one another and with the City.	A = Some impact, but capable of mitigation	Amber: Development would decrease distance between City and Grantchester but could be mitigated.

To maintain and enhance	RR = Very high and high	Red Red: There would be a	
the quality of the setting of	impacts	significant negative impact	
Cambridge		to the setting of the City.	
Key views of Cambridge /	R = Significant negative	Red: There are very	
Important views	impact from loss or	important views to the	
•	degradation of views.	historic centre from the	
		west which would be	
		negatively impact.	
Soft green edge to the City	R = Existing high quality	Red: Development would	
	edge, significant negative	have negative impact on	
	impacts incapable of	the soft green edge.	
	mitigation.		
Distinctive urban edge	R = Existing high quality	Red: The existing urban	
	edge, significant negative	edge is green and abrupt	
	impacts incapable of	and is distinctive in the	
	mitigation.	Cambridge context.	
		Development would have a	
		negative impact.	
Green corridors penetrating	G = No loss of land forming	Green: No loss of green	
into the City	part of a green corridor /	corridor.	
	significant opportunities for		
	enhancement through		
	creation of a new green		
	corridor		
The distribution, physical	A = Negative impacts but	Amber: Development would	
separation, setting, scale	capable of partial mitigation	decrease distance between	
and character of Green Belt		City and Grantchester but	
villages (SCDC only)	D. Circuition at an exetting	could be mitigated.	
A landscape which has a	R = Significant negative	Red: Site adjacent to rural	
strongly rural character	impacts incapable of	hinterland and has a strong	
	satisfactory mitigation	rural character. Any new	
		development could have a negative impact, but could	
		be mitigated.	
<u> </u>			
Overall conclusion on	RR = Very high and high	Red, Red: This site is on	
Green Belt	impacts	the edge of the city and	
		presents an abrupt	
		suburban/rural edge and is	
		highly visible from the west and south. Any form of	
		development would have a	
		significant negative impact.	
Impact on national Nature	Conservation Designations	organioant negative impact.	
Criteria	Performance	Comments	
Would allocation impact	G = Site is not near to an	Green: No	
upon a Site of Special	SSSI with no or negligible		
Scientific Interest (SSSI)?	impacts		
Impact on National Heritag			
Criteria	Performance	Comments	
Will allocation impact upon	G = Site is not on or	Green: No	
a Scheduled Ancient	adjacent to a SAM		
Monument (SAM)?			
Would development impact	G = Site does not contain or	Green: No	

upon Listed Buildings?	adjoin such buildings, and	
	there is no impact to the	
Part P. Daliyarability and V	setting of such buildings	
Part B: Deliverability and Vi		Commonts
Criteria Is the site allocated or safeguarded in the Minerals and Waste LDF?	Performance G = Site is not within an allocated or safeguarded area.	Comments Green: Site is not allocated / identified or a mineral or waste management use through the adopted Minerals and Waste Core Strategy or Site Specific Proposals Plan. It does not fall within a Minerals Safeguarding Area; a Waste Water Treatment Works or Transport Zone Safeguarding Area; or a Minerals or Waste
Is the site located within the Cambridge Airport Public Safety Zone (PSZ) or Safeguarding Zone?	A = Site or part of site within the SZ	Consultation Area. Amber: No erection of buildings, structures and works exceeding 150ft (45.7m) in height
Is there a suitable access to the site?	A = Yes, with mitigation	Amber: The size of the proposed development would require modifications to Grantchester Road and would result in the nature of the road changing significantly.
Would allocation of the site have a significant impact on the local highway capacity?	A = Insufficient capacity. Negative effects capable of appropriate mitigation.	Amber: Insufficient capacity. Negative effects capable of appropriate mitigation. This site is of a scale that would trigger the need for a Transportation Assessment (TA) and Travel Plan (TP), regardless of the need for a full Environmental Impact Assessment. S106 contributions and mitigation measures will be required where appropriate.
		Any Cambridge Area Transport Strategy or other plans will also need to be taken into account. The size of the proposed development would require

Would allocation of the site have a significant impact on the strategic read network	A = Insufficient capacity. Negative effects capable of	modifications to Grantchester Road and would result in the nature of the road changing significantly. Amber: Insufficient capacity. Negative effects
have a significant impact on the strategic road network capacity?		capable of appropriate mitigation. With regard to the A14 the Department for Transport announced in July that the A14 improvement scheme has been added to the national roads programme. Design work is underway on a scheme that will incorporate a Huntingdon Southern Bypass, capacity enhancements along the length of the route between Milton Interchange to the North of Cambridge and Huntingdon, and the construction of parallel local access roads to enable the closure of minor junctions onto the A14. The main impact, in relation to Grange Farm and other potential Local Plan sites, is that existing capacity constraints on the A14 between Cambridge and Huntingdon will be removed. The funding package and delivery programme for the scheme is still to be confirmed, and major development in the Cambridge area, which will benefit from the enhanced capacity, will undoubtedly be required to contribute towards the scheme costs,
		either directly or through the Community Infrastructure Levy. The earliest construction start would be 2018, with delivery by the mid-2020s being possible.
Is the site part of a larger	A = Some impact	Amber: Yes, the site is part

site and could it prejudice development of any strategic sites?		of a group of playing field sites.
Are there any known legal issues/covenants that could constrain development of the site?	R = Yes	Red: Yes promoter is not landowner
Timeframe for bringing the site forward for development?	R = Beyond 2031 (beyond plan period)	Red: No evidence of landowner intentions
Would development of the site require significant new / upgraded utility infrastructure?	A = Yes, significant upgrades likely to be required, constraints capable of appropriate mitigation	Amber: Improved utilities required. The developer will need to liaise with the relevant service provider/s to determine the appropriate utility infrastructure provision.
Would development of the site be likely to require new education provision?	A = School capacity not sufficient, constraints can be appropriately mitigated	Amber: County Education comments awaited. Expect appropriate education provision to be made. For smaller sites this is likely to be off site.

Level 2			
	Accessibility to existing centres and services		
Criteria	Performance	Comments	
How far is the site from the nearest District or Local centre?	A = 400-800m	Amber: The site is within 400-800m (as the crow flies) of the Local Centre Grantchester Street, Newnham.	
How far is the nearest health centre or GP service in Cambridge?	R = >800m	Red: Site part within 800m limit and part beyond 800m limit from nearest health centre or GP service	
Would development lead to a loss of community facilities?	G = Development would not lead to the loss of any community facilities or appropriate mitigation possible	Green: No loss of community facilities	
How well would the development on the site integrate with existing communities?	A = Adequate scope for integration with existing communities	Amber: Adequate scope to integrate with existing communities through good design	
How far is the nearest secondary school?	A = 1-3km	Amber: Site is between 1 and 3km from nearest secondary school.	
How far is the nearest primary school?	City preference: A = 400-800m SCDC:	Amber: Site is between 400 and 800m from nearest primary school.	

	G = <1km or non housing allocation or site large enough to provide new school	
Would development protect the shopping hierarchy, supporting the vitality and viability of Cambridge, Town, District and Local Centres?	R = Significant negative effect A = Negative effect G = No effect or would support the vitality and viability of existing centres	Green: The site is too small to support a new Local Centre. The nearest Local Centre is Grantchester Street, Newnham. Additional population at this site may help to further support this relatively small Local Centre.
Accessibility to outdoor fac		
Criteria	Performance	Comments
Would development result in the loss of land protected by Cambridge Local Plan policy 4/2 or South Cambridgeshire Development Control policy SF/9? (excluding land which is protected only because of its Green Belt status).	R=Yes	Red: Identified in City Council Open Space & Recreation Strategy and 2006 Local Plan as protected open space and of environmental importance.
If the site is protected open space can the open space be replaced according to CLP Local Plan policy 4/2 Protection of Open Space or South Cambridgeshire Development Control policy SF/9 (for land in South Cambridgeshire)?	G=Yes	Red: Any future development would need to satisfactorily incorporate the environmentally sensitive protected open space or demonstrate it can be reprovided elsewhere in an appropriate manner.
If the site does not involve any protected open space would development of the site be able to increase the quantity and quality of publically accessible open space /outdoor sports facilities and achieve the minimum standards of onsite public open space provision?	R= No, the site by virtue of its size is not able to provide the minimum standard of OS.	Red: Loss of Protected Open Space (land protected by Local Plan Policy 4/2)
Supporting Economic Grov		
Criteria	Performance	Comments
How far is the nearest main employment centre?	G = <1km or allocation is for or includes a significant element of employment or is for another non- residential use	Green: Site is within 1km of an employment centre
Would development result in the loss of employment land identified in the	G = No loss of employment land / allocation is for employment development	Green: Development would not lead to the loss of employment land identified

Employment Land Review?		in the Employment Land
		Review
Would allocation result in	A = Not within or adjacent	Amber: Site in Newnham
development in deprived	to the 40% most deprived	LSOA 7984: 4.61 and
areas of Cambridge?	Super Output Areas within	Newnham LSOA 7985: 5.07
	Cambridge according to the	
	Index of Multiple	
Sustainable Transport	Deprivation 2010.	
Criteria	Performance	Comments
What type of public	R = Service does not meet	Red: No, service does not
transport service is	the requirements of a high	meet the requirements of a
accessible at the edge of	quality public transport	high quality public transport
the site?	(HQPT)	(HQPT)
How far is the site from an	R = >800m	Red: Site is greater than
existing or proposed train		800m from either an
station?		existing or proposed train station.
What type of cycle routes	A = Medium quality off-road	Amber: Links to quiet
are accessible near to the	path.	residential roads (assuming
site?	pain	the cycle route to Millington
		Rd is maintained and the
		gap widened) but then need
		to link to off road facility on
		Barton Road which is not
		direct.
SCDC Would development	GG = Score 19-24 from 4	Total Score = 20
reduce the need to travel	criteria below	
and promote sustainable		
transport choices: SCDC Sub-indicator:	Within 400m (6)	Newnham, Selwyn Road
Distance to a bus stop / rail	Within 400m (0)	Newman, Selwyn Road
station		
SCDC Sub-indicator:	60 minute service (2)	18 / 18A Service
Frequency of Public		
Transport		
SCDC Sub-Indicator:	20 minutes or less (6)	10 minutes – (Newnham,
Typical public transport		Selwyn Road – Cambridge,
journey time to Cambridge		Drummer Street)
City Centre		
SCDC Sub-indicator:	Up to 5km (6)	1.03km ACF
Distance for cycling to City Centre		
Air Quality, pollution, conta	mination and noise	
Criteria	Performance	Comments
Is the site within or near to	G = >1000m of an AQMA,	Green: Will require Air
an AQMA, the M11 or the	M11, or A14	Quality Assessment due to
A14?		size.
		More than 1000m from M11
		and A14.
Would the development of	A = Adverse impact	Amber: The development
the site result in an adverse impact/worsening of air		may have an adverse impact on air quality.
		i moaci on air quailiv

quality?		Further assessment is
quality:		required.
Are there potential noise and vibration problems if the site is developed, as a receptor or generator?	A = Adverse impacts capable of adequate mitigation	Amber: Frontage will be the noisiest part of the site from the road. Noise assessment and potential noise mitigation needed.
		Unable to answer vibration and/or generator question at this stage. It will depend on development characteristics.
Are there potential light pollution problems if the site is developed, as a receptor or generator?	G = No adverse effects or capable of full mitigation	Green: From purely the residential amenity point of view the light impact from development would require assessment in the ES but could be fully mitigated.
		Other agencies should be consulted regarding the impact on wild life, night sky and the County Council regarding impact on public highways.
Are there potential odour problems if the site is developed, as a receptor or generator?	G = No adverse effects or capable of full mitigation	Green: No adverse effects for residential use
Is there possible contamination on the site?	G = Site not within or adjacent to an area with a history of contamination	Green: There are no known former industrial activities on or in close proximity to the site.
Protecting Groundwater		
Criteria	Performance	Comments
Would development be within a source protection zone? Groundwater sources (e.g. wells, boreholes and springs) are used for public drinking water supply. These zones show the risk of contamination from any activities that might cause pollution in the area.	R = Within SPZ 1 G = Not within SPZ1 or allocation is for greenspace	Green: Not within SPZ1

Protecting the townscape and historic environment (Landscape addressed by Green Belt criteria)		
Criteria	Performance	Comments
Would allocation impact	G = Site does not contain or	Green: Site does not
upon a historic	adjoin such areas, and	contain or adjoin such
park/garden?	there is no impact to the	areas, and there is no

	setting of such areas	impact to the setting of such areas
Would development impact upon a Conservation Area?	A = Site contains, is adjacent to, or within the setting of such an area with potential for negative impacts capable of appropriate mitigation	Amber: This site borders both the Newnham Croft and West Cambridge Conservation Areas which are located immediately east. There are several Buildings of Local Interest on Millington Road (see note below). Careful design would be required in respect of building design, height, landscape and access in order to achieve acceptable mitigation of harmful impacts on these established Conservation Areas.
Would development impact upon buildings of local interest (Cambridge only)	A = Site contains, is adjacent to, or within the setting of such buildings with potential for negative impacts capable of appropriate mitigation	Amber: There are six Buildings of Local Interest on Millington Road immediately east of the site. Mitigation of any potential impacts would require a similar approach as that noted above in respect of the Conservation Areas.
Would development impact upon archaeology?	A = Known archaeology on site or in vicinity	Amber: NGR: 543760 257190 River Cam terraces along the Barton Road and Newnham are host to late prehistoric to Saxon settlement. (eg MCB15026, MCB16190). A moated medieval site is located at Dumpling Farm (MCB11422) and the watercourses from it connect to the Cam.

Making Efficient Use of Land		
Criteria	Performance	Comments
Would development lead to the loss of the best and most versatile agricultural land?	G = Neutral. Development would not affect grade 1 and 2 land.	Green: Small area on urban land with the remainder on Grade 3 land.
Would development make use of previously developed land (PDL)? (CITY)	R = No	Red: No
Would development make use of previously developed land (PDL)? (SCDC)	A=No	Amber: No

Biodiversity and Green Infrastructure				
Criteria	Performance	Comments		
Would development impact upon a locally designated wildlife site i.e. (Local Nature Reserve, County Wildlife Site, City Wildlife Site)	G = Does not contain, is not adjacent to or local area will be developed as greenspace	Green: Does not contain, is not adjacent to locally designated wildlife sites		
Does the site offer opportunity for green infrastructure delivery?	A = No significant opportunities or loss of existing green infrastructure capable of appropriate mitigation	Amber: No significant opportunities or loss of existing green infrastructure		
Would development reduce habitat fragmentation, enhance native species, and help deliver habitat restoration (helping to achieve Biodiversity Action Plan targets?)	G = Development could have a positive impact by enhancing existing features and adding new features or network links	Green: Boundary features of playing fields often form useful corridors for foraging and dispersing mammals, birds and invertebrates. Proposals should seek to retain mature trees, hedgerows and areas of scrub. Opportunities for small scale woodland planting and creation of wetland features. Habitat links to adjoining countryside should be maintained and enhanced.		
Are there trees on site or immediately adjacent protected by a Tree Preservation Order (TPO)?	A = Any adverse impact on protected trees capable of appropriate mitigation	Amber: One TPO on the boundary		
Any other information not c	aptured above?			
Townscape Comments – Wider Area: The area would require direct access onto Granchester Road, either in the form of a an intersection serving either side of Granchester Road or via other, or additional, access points. Development would need to "back" onto existing development to the north and east, and would require pedestrian/cycle links within/beyond the site. In approaching the lands from Granchester, a new city "edge" would be created. Townscape Comments - Site Specific: Site 895 backs directly onto properties fronting Selwyn Road and would require a well designed landscaped buffer/setback to those properties.				
Conclusions				
Cross site comparison		Deale		
Level 1 Conclusion (after allowing scope for mitigation)	A = Some constraints or adverse impacts	Red: - Very significant impact on Green Belt purposes - No evidence of landowner intention to develop		
Level 2 Conclusion (after	A = Some constraints or	Red:		

allowing scope for mitigation)	adverse impacts	 Site is further than 800m from a health centre/GP and its small size would mean it could not provide for new health facilities on site. It is not accessible to high quality public transport. Development would result in the loss of a playing field designated as public open space. This open space would have to be satisfactorily replaced elsewhere.
Overall Conclusion	R = Site with no significant	Red:
	development potential	Site with no significant
	(significant constraints	development potential
	and adverse impacts)	(significant constraints and
Viebility feedback (from	D. Unlikely to be viek!	adverse impacts)
Viability feedback (from	R = Unlikely to be viable,	Sites ranked A or G will be
consultants)	A = May be viable	taken forward for viability
	G = Likely to be viable	assessment by consultants

Cambridge City Council / South Cambridgeshire District Council

Site Information Broad Location 2 Playing Fields Off Site reference number(s): CC901 Site name/address: Wests Renault RUFC Grantchester Road Functional area (taken from SA Scoping Report): West Cambridge Map:

Green Belt Site and Sustainability Appraisal Assessment Proforma

Site description: This is one of a number of college playing fields located to the south of Newnham off Grantchester Road. The area is relatively level with views into open countryside to the south towards Grantchester and along the River Cam immediately east. The land is slightly elevated above the land to the east that forms part of the Cam river valley and Grantchester Meadows.

Current use(s): Playing fields and sports pavilion

Proposed use(s): Residential

Site size (ha): 8.55 South Cambridgeshire: 0.00 ha Cambridge: 8.55ha Assumed net developable area: 4.28-6.41ha (assuming 50%net or 75% net) Assumed residential density: 45dph

Potential residential capacity: 192-289

Site owner/promoter: Owner known

Landowner has agreed to promote site for development?: No

Site origin: Site submitted by member of the public

Relevant planning history: No relevant planning applications for residential use.		
Level 1 Part A: Strategic Considerations		
	il's Sustainable Development	t Strategy (SDS)
Criteria	Performance (fill with relevant colour R G B or RR R A G GG etc and retain only chosen score text)	Comments
Is the site within an area that has been identified as suitable for development in the SDS?	R = No G = Yes	
Flood Risk		
Criteria Is site within a flood zone?	Performance R = Flood risk zone 3	Comments Red:Significant parts of the site is in functional floodplain (3b) and is therefore unsuitable for development.
Is site at risk from surface water flooding?	R = High risk,	Red: Significant surface water flooding for the majority of the site, mitigation would be difficult due to the high risk.
Green Belt		
Criteria	Performance	Comments
What effect would the development of this site have on Green Belt purposes, and other matters important to the special character of Cambridge and setting?	See below	Site is on the edge of the City with clear, open views from west. Current use as sports pitches with associated lighting visually degrades this area slightly.
To preserve the unique character of Cambridge as a compact and dynamic City with a thriving historic core	Distance from edge of the defined City Centre is under 2.5 Km to approximate centre of site	Green: The west edge of Cambridge is important because it demonstrates compactness. However development in this location would do little to increase distance from edge to centre.
To prevent communities in the environs of Cambridge from merging into one another and with the City.	R = Significant negative impacts	Red: Development would move the urban edge closer to Grantchester.
To maintain and enhance the quality of the setting of Cambridge	RR = Very high and high impacts	Red Red: There would be a significant negative impact to the setting of the City.
Key views of Cambridge / Important views	R = Significant negative impact from loss or degradation of views.	Red: There are very important views to the historic centre from the west which would be negatively

		impact.
Soft green edge to the City Distinctive urban edge	R = Existing high quality edge, significant negative impacts incapable of mitigation. R = Existing high quality	Red: Rugby Ground lighting lessens the quality of the edge slightly, but development would have negative impact. Red: Rugby Ground and
	edge, significant negative impacts incapable of mitigation.	associated lighting lessens the quality of the edge, but distinctive urban edge would be negatively affected.
Green corridors penetrating into the City	G = No loss of land forming part of a green corridor / significant opportunities for enhancement through creation of a new green corridor	Green: No loss of green corridor.
The distribution, physical separation, setting, scale and character of Green Belt villages (SCDC only)	R = Significant negative impacts incapable of satisfactory mitigation	Red: Decreases distance between City and Grantchester
A landscape which has a strongly rural character	R = Significant negative impacts incapable of satisfactory mitigation	Red: the strongly rural character of the area would be negatively impacted.
Overall conclusion on Green Belt	RR = Very high and high impacts	Red, Red: This site is on the edge of the city and presents an abrupt suburban/rural edge and is highly visible from the west and south. Any form of development would have a significant negative impact.
Impact on national Nature (
Criteria	Performance	Comments
Would allocation impact upon a Site of Special Scientific Interest (SSSI)?	G = Site is not near to an SSSI with no or negligible impacts	Green: No
Impact on National Heritage		
Criteria	Performance	Comments
Will allocation impact upon a Scheduled Ancient Monument (SAM)?	G = Site is not on or adjacent to a SAM	Green: No
Would development impact upon Listed Buildings?	G = Site does not contain or adjoin such buildings, and there is no impact to the setting of such buildings	Green: No
Part B: Deliverability and V	iability Criteria	

l or se ore ic	Comments Green: Site is not allocat / identified or a mineral of	Performance G = Site is not within an	Criteria
l or se ore ic		G = Old IS HOL WILLIIT all	Is the site allocated or
ore ic		allocated or safeguarded	safeguarded in the Minerals
ore ic	waste management use	area.	and Waste LDF?
ic	through the adopted		
ic	Minerals and Waste Cor		
	Strategy or Site Specific		
o not	Proposals Plan. It does r		
	fall within a Minerals		
	Safeguarding Area; a		
nt	Waste Water Treatment		
	Works or Transport Zone		
	Safeguarding Area; or a		
u	Minerals or Waste		
	Consultation Area.		
No	Amber: Site within SZ. N	A = Site or part of site within	Is the site located within the
110	erection of buildings,	the SZ	Cambridge Airport Public
	structures or works		Safety Zone (PSZ) or
ht		· · · · · · · · · · · · · · · · · · ·	,
		A = Yes with mitigation	
-		N = 103, With Hitigation	
5111	• • •		
1			
	of the road changing		
	<u> </u>		
			e 1
		appropriate mitigation.	the local highway capacity?
	appropriate mitigation.		
hat	This site is of a scale the		
	÷		
aci			
	Assessment.		
Ч	S106 contributions and		
	•		
mate.			
other			
20			
	The size of the proposed		
ed	development would requ		
	modifications to		
quire			
quire d	modifications to		
he ant anc atu ble hat for me TP fo act d iill k		A = Yes, with mitigation A = Insufficient capacity. Negative effects capable of appropriate mitigation.	Safeguarding Zone? Is there a suitable access to the site? Would allocation of the site have a significant impact on the local highway capacity?

		significantly.
		The proposal will result in a significant loss of existing hedge.
Would allocation of the site have a significant impact on the strategic road network capacity?	A = Insufficient capacity. Negative effects capable of appropriate mitigation.	Amber: Insufficient capacity. Negative effects capable of appropriate mitigation.
		With regard to the A14 the Department for Transport announced in July that the A14 improvement scheme has been added to the national roads programme. Design work is underway on a scheme that will incorporate a Huntingdon Southern Bypass, capacity enhancements along the length of the route between Milton Interchange to the North of Cambridge and Huntingdon, and the construction of parallel local access roads to enable the closure of minor junctions onto the A14. The main impact, in relation to Grange Farm and other potential Local Plan sites, is that existing capacity constraints on the A14 between Cambridge and Huntingdon will be removed. The funding package and delivery programme for the scheme is still to be confirmed, and major development in the Cambridge area, which will benefit from the enhanced capacity, will undoubtedly be required to contribute towards the scheme costs, either directly or through the Community Infrastructure Levy. The earliest construction start would be 2018, with delivery by the mid-2020s being possible.

Is the site part of a larger site and could it prejudice development of any strategic sites?	A = Some impact	Amber: The site could be developed without prejudicing the development of any other sites. However there could be a cumulative effect with regards to transport on Grantchester Road if the other playing field sites in the area were also developed.
Are there any known legal issues/covenants that could constrain development of the site?	R = Yes	Red: Yes, promoter is not landowner.
Timeframe for bringing the site forward for development?	R = Beyond 2031 (beyond plan period)	Red: No evidence of landowner intentions.
Would development of the site require significant new / upgraded utility infrastructure?	A = Yes, significant upgrades likely to be required, constraints capable of appropriate mitigation	Amber: Utility reinforcements required. The developer will need to liaise with the relevant service provider/s to determine the appropriate utility infrastructure provision.
Would development of the site be likely to require new education provision?	A = School capacity not sufficient, constraints can be appropriately mitigated	Amber: County Education comments awaited. Expect appropriate education provision to be made. For smaller sites this is likely to be off site.

Level 2		
Accessibility to existing centres and services		
Criteria	Performance	Comments
How far is the site from the nearest District or Local centre?	R = >800m	Red: Half of the site is within 400-800m, and half more than 800m (as the crow flies) of the Local Centre Grantchester Street, Newnham.
How far is the nearest health centre or GP service in Cambridge?	R = >800m	Red: Site is over 800m from nearest health centre or GP service.
Would development lead to a loss of community facilities?	G = Development would not lead to the loss of any community facilities or appropriate mitigation possible	Green: No
How well would the development on the site integrate with existing	A = Adequate scope for integration with existing communities	Amber: Adequate scope to integrate with existing communities through good

communities?		design
How far is the nearest secondary school?	A = 1-3km	Amber: Site is between 1 and 3km from nearest secondary school.
How far is the nearest primary school?	City preference: R = >800m	Red: Site clips 800m limit from nearest primary school, Newnham Croft.
		School, Newnham Oron.
	SCDC:	
	G = <1km or non housing allocation or site large enough to provide new school	
Would development protect the shopping hierarchy, supporting the vitality and viability of Cambridge, Town, District and Local Centres?	G = No effect or would support the vitality and viability of existing centres	Green: The site is too small to support a new Local Centre. The nearest Local Centre is Grantchester Street, Newnham. Additional population at this site may help to further support this relatively small Local Centre, although it is further than 800m away.
Accessibility to outdoor fac	· · ·	-
Criteria	Performance	Comments
Would development result in the loss of land protected by Cambridge Local Plan policy 4/2 or South Cambridgeshire Development Control policy SF/9? (excluding land which is protected only because of its Green Belt status).	R=Yes	Red: Identified in City Council Open Space & Recreation Strategy and 2006 Local Plan as protected open space and of environmental importance
If the site is protected open space can the open space be replaced according to CLP Local Plan policy 4/2 Protection of Open Space or South Cambridgeshire Development Control policy SF/9 (for land in South Cambridgeshire)?	R=No	Red: Any future development would need to satisfactorily incorporate the environmentally sensitive protected open space or demonstrate it can be reprovided elsewhere in an appropriate manner.
If the site does not involve any protected open space would development of the site be able to increase the quantity and quality of publically accessible open space /outdoor sports facilities and achieve the minimum standards of	R= No, the site by virtue of its size is not able to provide the minimum standard of OS.	Red: Loss of Protected Open Space (land protected by Local Plan Policy 4/2)

onsite public open space provision? Supporting Economic Grow		
Criteria	Performance	Comments
How far is the nearest main employment centre?	G = <1km or allocation is for or includes a significant element of employment or is for another non- residential use	Green: Site is within 1km of an employment centre
Would development result in the loss of employment land identified in the Employment Land Review?	G = No loss of employment land / allocation is for employment development	Green: Development would not lead to the loss of employment land identified in the Employment Land Review
Would allocation result in development in deprived areas of Cambridge?	A = Not within or adjacent to the 40% most deprived Super Output Areas within Cambridge according to the Index of Multiple Deprivation 2010.	Amber: Site in Newnham LSOA 7984: 4.61 and adjacent to Barton LSOA 8225: 7.07
Sustainable Transport		
Criteria	Performance	Comments
What type of public transport service is accessible at the edge of the site?	R = Service does not meet the requirements of a high quality public transport (HQPT)	Red: No high quality bus services within 400m, so the site does not meet the Local Plan (Policy 8/7) definition of high quality public transport.
How far is the site from an existing or proposed train station?	R = >800m	Red: More than 800m.
What type of cycle routes are accessible near to the site?	A = Medium quality off-road path.	Amber: If cycle-friendly traffic calming on Grantchester Road provided to make the link to the Barton Road off-road facility safer for cyclists.
SCDC Would development reduce the need to travel and promote sustainable transport choices:	GG = Score 19-24 from 4 criteria below	Total Score = 20
SCDC Sub-indicator: Distance to a bus stop / rail station	Within 400m (6)	Newnham, Selwyn Road
SCDC Sub-indicator: Frequency of Public Transport	60 minute service (2)	18 / 18A Service

SCDC Sub-Indicator:	20 minutes or loss (6)	10 minutes (Nownham
	20 minutes or less (6)	10 minutes – (Newnham,
Typical public transport		Selwyn Road – Cambridge,
journey time to Cambridge		Drummer Street)
City Centre		
SCDC Sub-indicator:	Up to 5km (6)	1.27km ACF
Distance for cycling to City		
Centre		
Air Quality, pollution, conta		
Criteria	Performance	Comments
Is the site within or near to	G = >1000m of an AQMA,	Green: Will require Air
an AQMA, the M11 or the	M11, or A14	Quality Assessment due to
A14?		size.
		More than 1000m from M11
		and A14.
Would the development of	A = Adverse impact	Amber: Development may
the site result in an adverse		adversely affect air quality.
impact/worsening of air		An air quality assessment is
•		
quality?	A - Advoracimacete	required.
Are there potential noise	A = Adverse impacts	Amber: Frontage will be the
and vibration problems if	capable of adequate	noisiest part of the site from
the site is developed, as a	mitigation	the road. Some uses
receptor or generator?		particularly industrial may
		affect the existing
		residential. Noise
		assessment and potential
		noise mitigation is needed.
		Unable to answer the
		vibration and/or generator
		question at this stage, it will
		depend on development
		characteristics.
Are there potential light	G = No adverse effects or	Green: From purely the
pollution problems if the site	capable of full mitigation	residential amenity point of
is developed, as a receptor		view the light impact from
or generator?		development would require
or generator i		assessment in the ES but
		could be fully mitigated.
		could be fully filligated.
		Other agencies should be
		consulted regarding the
		impact on wild life, night sky
		and the County Council
		regarding impact on public
		highways.
Are there potential odour	G = No adverse effects or	Green: No adverse effects
problems if the site is	capable of full mitigation	
developed, as a receptor or		
generator?		
Is there possible	G = Site not within or	Green: There are no known
contamination on the site?	adjacent to an area with a	former or current industrial
	history of contamination	uses on and off the site.
Protecting Groundwater		
Criteria	Performance	Comments

Would development be within a source protection zone? Groundwater sources (e.g. wells, boreholes and springs) are used for public drinking water supply. These zones show the risk of contamination from any activities that might cause pollution in the area.	G = Not within SPZ1 or allocation is for greenspace	Green: Not within SPZ 1.
---	--	--------------------------

Protecting the townscape and historic environment (Landscape addressed by Green Belt criteria)		
Criteria	Performance	Comments
Would allocation impact upon a historic park/garden?	G = Site does not contain or adjoin such areas, and there is no impact to the setting of such areas	Green: No
Would development impact upon a Conservation Area?	G = Site does not contain or adjoin such an area, and there is no impact to the setting of such an area	Green: No
Would development impact upon buildings of local interest (Cambridge only)	G = Site does not contain or adjoin such buildings, and there is no impact to the setting of such buildings	Green: No
Would development impact upon archaeology?	A = Known archaeology on site or in vicinity	Amber: National Grid Reference 543550 257110. River Cam terraces along the Barton Road and Newnham are host to late prehistoric to Saxon settlement.(Monuments in Cambridge eg MCB15026, MCB16190). A moated medieval site is loated at Dumpling Farm (MCB11422) and the watercourses from it connect to the Cam. A programme of archaeological works should be undertaken prior to the submission of any planning application.

Making Efficient Use of Land			
Criteria	Performance	Comments	
Would development lead to the loss of the best and most versatile agricultural land?	G = Neutral. Development would not affect grade 1 and 2 land.	Green: Small area of Grade 3 land with the remainder on urban land.	

Would development make use	R = No	No
of previously developed land (PDL)? (CITY)		
Would development make use	A=No	Amber: No
of previously developed land	A=NO	Allibel. No
(PDL)? (SCDC)		
() ()		
Biodiversity and Green Infrast		
Criteria	Performance	Comments
Would development impact upon a locally designated wildlife site i.e. (Local Nature Reserve, County Wildlife Site, City Wildlife Site)	A = Contains or is adjacent to an existing site and impacts capable of appropriate mitigation	Amber: Boundary features of playing fields often form useful corridors for foraging and dispersing mammals, birds and invertebrates. Proposals should seek to retain
		mature trees, hedgerows and areas of scrub.
Does the site offer opportunity	A = No significant	Amber: No significant
for green infrastructure	opportunities or loss of	opportunities
delivery?	existing green infrastructure	opportaintieo
	capable of appropriate	
	mitigation	
Would development reduce	G = Development could	Green: Boundary features
habitat fragmentation, enhance native species, and help	have a positive impact by	of playing fields often form
deliver habitat restoration	enhancing existing features	useful corridors for
(helping to achieve Biodiversity	and adding new features or network links	foraging and dispersing mammals, birds and
Action Plan targets?)		invertebrates. Proposals
		should seek to retain
		mature trees, hedgerows
		and areas of scrub.
		Opportunities for small
		scale woodland planting
		and creation of wetland
		features. Habitat links to
		adjoining countryside
		should be maintained and
Are there trees on site or	A = Any advorce impact on	enhanced. Amber: A dozen or so
immediately adjacent protected	A = Any adverse impact on protected trees capable of	TPOs on the northern
by a Tree Preservation Order	appropriate mitigation	periphery.
(ŤPO)?	G = Site does not contain or	peripriory.
	adjoin any protected trees	
Any other information not o		
Conclusions		
Cross site comparison		
Level 1 Conclusion (after	R = Significant constraints	Red:
allowing scope for	or adverse impacts	- Very significant impact on
mitigation)		Green Belt purposes
		-Significant flooding
		problems
		- No evidence of

		landowner intention to develop
Level 2 Conclusion (after allowing scope for mitigation)	R = Significant constraints or adverse impacts	Red: -Site is not near to local facilities such as district / local centre, GP surgery and primary school, and due to its size it is less likely to be able to provide for new facilities. -It is not accessible to high quality public transport. -Development would result in the loss of a playing field designated as public open space. This open space would have to be satisfactorily replaced elsewhere.
Overall Conclusion	R = Site with no significant development potential (significant constraints and adverse impacts)	Red: Site with no significant development potential (significant constraints and adverse impacts)
Viability feedback (from consultants)	R = Unlikely to be viable, A = May be viable G = Likely to be viable	Sites ranked A or G will be taken forward for viability assessment by consultants